Construction Notice for the Sifford-Ruble 2 138 kV Tie-Lines Project



An **AEP** Company

PUCO Case No. 24-2384-EL-BNR

Submitted to: The Ohio Power Siting Board Pursuant to Ohio Administrative Code Section 4906-6-05

Submitted by: Ohio Power Company

April 10, 2024

Construction Notice

Ohio Power Company Sifford-Ruble 2 138 kV Transmission Tie-Lines Project

4906-6-05

Ohio Power Company (the "Company") provides the following information to the Ohio Power Siting Board ("OPSB") pursuant to Ohio Administrative Code Section 4906-6-05.

4906-6-5(B) General Information

B(1) Project Description

The name of the project and applicant's reference number, names and reference number(s) of resulting circuits, a brief description of the project, and why the project meets the requirements for a Construction Notice.

The Company proposes to construct the Sifford-Ruble 2 138 kV Transmission Tie-Lines Project (the "Project") in the City of Lancaster, Fairfield County, Ohio. Previously, the Company filed and in-serviced the Sifford-Ruble 138 kV Tie Lines (approved in Case No. 22-0153-EL-BNR) to serve the initial customer request. The Project will add two additional, separate single circuit tie-lines, totaling approximately 0.3 miles each, between the Company's Sifford Station (approved in Case No. 21-0860-EL-BLN) and the customer's stepdown substation (Ruble Station), collectively known as Sifford-Ruble 2 138 kV Transmission Tie Line. The Project is entirely within customer-owned property and no additional right-of-way ("ROW") is needed. The location of the customer's property and proposed transmission line corridor (collectively the "Project Area") are shown on Figure 1 and Figure 2 in Appendix A.

The Project meets the requirements for a Construction Notice ("CN") because it is within the types of projects defined by item (1)(d)(i) of Ohio Administrative Code Section 4906-1-01 Appendix A of the Application Requirement Matrix For Electric Power Transmission Lines:

- (1) New construction extension, or relocation of single or multiple circuit electric power transmission line(s), or upgrading existing transmission or distribution line(s) for operation at a higher transmission voltage, as follows:
 - (d) *Line*(*s*) *primarily needed to attract or meet the requirements of a specific customer or customers, as follows:*
 - (i) The line is completely on the property owned by the specific customer or the applicant.

The Project has been assigned PUCO Case No. 24-2384-EL-BNR.

B(2) Statement of Need

If the proposed project is an electric power transmission line or gas or natural gas transmission line, a statement explaining the need for the proposed facility.

An existing customer has requested additional electric service to support the second phase of their operational build out in Fairfield County, Ohio. To serve the requested 96 MW of additional load, the Company will install two 138 kV tie-lines to increase the capacity to the customer stepdown station (Ruble Station). To meet the customer's redundancy requirements to the site, the tie lines will be built on single circuit structures.

Failure to move forward with the proposed Project will result in the Company's inability to serve the customer's load expectations and thereby jeopardize the customer's plans in the area.

The need and solution for the supplemental Project was presented and reviewed with stakeholders at the PJM SRRTEP meetings on October 20, 2023, and March 15, 2024, respectively (see Appendix B). The Project has not been assigned an s-number at this time. This Project will be included in the Company's 2024 Long Term Forecast Report.

B(3) Project Location

The applicant shall provide the location of the project in relation to existing or proposed lines and substations shown on an area system map of sufficient scale and size to show existing and proposed transmission facilities in the Project Area.

The location of the Project in relation to existing and proposed transmission lines and substation is shown in Figure 1 of Appendix A.

B(4) Alternatives Considered

The applicant shall describe the alternatives considered and reasons why the proposed location or route is best suited for the proposed facility. The discussion shall include, but not be limited to, impacts associated with socioeconomic, ecological, construction, or engineering aspects of the project.

The Project is located on customer property. Based on the customer's proposed development and existing facilities in the area, the proposed location is the most suitable location for the Project. Other alternatives would require impacting neighboring properties, as opposed to remaining entirely on the customer's property, and would add additional transmission length to the Project without any additional benefit. The transmission line interconnection is located on customer property within their industrial development. The proposed Project is not anticipated to impact wetlands, streams, or any known cultural resource areas eligible for the National Register of Historic Places ("NRHP"). Additionally, no residences are located within 1,000 feet of the Project. Therefore, this alternative represents the most suitable location and is the most appropriate solution for meeting the Company's and specific customer's needs in the area.

B(5) Public Information Program

The applicant shall describe its public information program to inform affected property owners and tenants of the nature of the project and the proposed timeframe for project construction and restoration activities.

The Company maintains a website (http//aeptransmission.com/ohio/) on which an electronic copy of this CN is available. An electronic copy of the CN will be served to the public library in each political subdivision affected by this Project.

B(6) Construction Schedule

The applicant shall provide an anticipated construction schedule and proposed in-service date of the project.

Construction of the Project is planned to begin in July 2024, and the anticipated in-service date is October 2024.

B(7) Area Map

The applicant shall provide a map of at least 1:24,000 scale clearly depicting the facility with clearly marked streets, roads, and highways, and an aerial image.

Figure 1 in Appendix A provides the proposed Project area on a map of 1:24,000-scale (1 inch equals 2,000 feet), showing the Project on the United States Geological Survey ("USGS") 7.5-minute topographic map of the Amanda, Ohio quadrangle. Figure 2 in Appendix A shows the Project Area on recent aerial photography, dated 2023, as provided by ESRI World Imagery, at a scale of 1:6,000 scale (1 inch equals 500 feet).

To visit the Project site from Columbus, Ohio, take I-70 East to U.S. 33 East toward Lancaster Cleveland for approximately 17 miles. Take the OH-188 Exit Lancaster/Circleville. Turn right (west) on OH-188 and travel 0.4 mile to Whiley Road. Turn right (north) on Whiley Road and continue for approximately 0.6 mile. The customer property is on the left (west) at the approximate address of 105 Whiley Road, Lancaster, Ohio 43130, at latitude 39.727034, longitude -82.691825.

B(8) Property Agreements

The applicant shall provide a list of properties for which the applicant has obtained easements, options, and/or land use agreements necessary to construct and operate the facility and a list of the additional properties for which such agreements have not been obtained.

The property required for the Project is provided in the table below:

Property Parcel Number	Agreement Type	Easement/ Option Obtained (Yes/No)
0571000230	New Easement Agreement	No

B(9) Technical Features

The applicant shall describe the following information regarding the technical features of the project:

B(9)(a) Operating characteristics, estimated number and types of structures required, and right-of-way and/or land requirements.

The transmission line construction is estimated to include the following:

Voltage:	138 kV
Conductors:	2 circuits of (3) 795 kCM DRAKE ACSR (26/7)
Static Wire:	(1) 7#8 Alumoweld & (1) 96-count OPGW
Insulators:	Polymer
ROW Width:	100 feet
Structure Type:	(6) single circuit, monopole steel self-supporting dead-end structures on concrete
	pier foundations
	(3) single circuit, monopole steel braced post structures with direct embed
	foundations
	(1) single circuit, monopole steel, self-supporting running angle suspension
	structure

B(9)(b) Electric and Magnetic Fields

For electric power transmission lines that are within one hundred feet of an occupied residence or institution, the production of electric and magnetic fields during the operation of the proposed electric power transmission line.

No occupied residences or institutions are located within 100 feet of the Project.

B(9)(c) Project Cost

The estimated capital cost of the project.

The capital cost estimate for the proposed Project, which is comprised of applicable tangible and capital costs, is approximately \$2,600,000 using a Class 4 estimate. Seventy percent of the costs will be recovered through reimbursement from the customer. The remaining 30% of the costs will be recovered through the Ohio Power Company's FERC formula rate (Attachment H-14 to the PJM OATT) and allocated to the AEP Zone pursuant to the PJM OATT.

B(10) Social and Economic Impacts

The applicant shall describe the social and ecological impacts of the project:

B(10)(a) Land Use Characteristics

Provide a brief, general description of land use within the vicinity of the proposed project, including a list of municipalities, townships, and counties affected.

An aerial photograph of the Project vicinity is provided as Figure 2 in Appendix A. The Project is located in the City of Lancaster, Fairfield County, Ohio. Land use in the Project Area consists of agricultural fields, wooded areas, and scattered residences. The Project site is part of an area within the City of Lancaster zoned as a heavy industrial district. No residences or institutions are within 1,000 feet of the Project. No tree clearing is anticipated for the Project.

B(10)(b) Agricultural Land Information

Provide the acreage and a general description of all agricultural land, and separately all agricultural district land, existing at least sixty days prior to submission of the application within the potential disturbance area of the project.

No agricultural land is located within the Project footprint. The Fairfield County Auditor reviewed the Project on April 4, 2024. The Project property was not identified as an Agricultural District Land parcel.

B(10)(c) Archaeological and Cultural Resources

Provide a description of the applicant's investigation concerning the presence or absence of significant archaeological or cultural resources that may be located within the potential disturbance area of the project, a statement of the findings of the investigation, and a copy of any document produced as a result of the investigation.

The Company's consultant completed Phase I Cultural Resource Management Investigations of the customer property, in 2013 and 2018. Previously identified archaeological resources are located in the area (project area and general vicinity), but none were evaluated as being significant for the NRHP. No further investigation was considered to be necessary by the consultant. No previously listed or identified historic properties were identified in the Project Area or its viewshed. The Ohio Historic Preservation Office ("SHPO") agreed that the archaeological sites and surrounding structures were not eligible for listing on the NRHP. The Company's consultant submitted a subsequent request in October 2023 for concurrence from SHPO that the Project will not impact any cultural resources and no additional coordination is necessary prior to construction. SHPO concurred that no further coordination is necessary unless the specifics of the project change or additional cultural resources are identified during construction (See Appendix C).

Ohio Power Company

B(10)(d) Local, State, and Federal Agency Correspondence

Provide a list of the local, state, and federal governmental agencies known to have requirements that must be met in connection with the construction of the project, and a list of documents that have been or are being filed with those agencies in connection with siting and constructing the project.

A Notice of Intent for the overall development was filed with the Ohio Environmental Protection Agency for authorization of construction storm water discharges under General Permit OHCD000006. The Company will also coordinate supplemental storm water permitting needs with the City of Lancaster for the additional work included in this Project, as required. The Company will implement and maintain best management practices as outlined in the Project-specific Storm Water Pollution Prevention Plan ("SWPPP") to minimize erosion control sediment to protect surface water quality during storm events.

Two wetlands, no streams, seven upland drainage features, and five open water features were identified in the ecological survey area (see Appendix D). No impacts to these features are anticipated as a result of the Project. Therefore, the Project will not require a Clean Water Act Section 404 Permit from the U.S. Army Corps of Engineers or a Section 401 Water Quality Certification from the OEPA.

The FEMA Flood Insurance Rate Map was reviewed to identify any floodplains/flood hazard areas that have been mapped within the Project Area (specifically, map number **39045C0230G**). Based on this mapping, no mapped FEMA floodplains are located in the Project Area. Therefore, no floodplain permit will be required for this Project.

There are no other known local, state, or federal requirements that must be met prior to commencement of the proposed Project.

B(10)(e) Threatened, Endangered, and Rare Species

Provide a description of the applicant's investigation concerning the presence or absence of federal and state designated species (including endangered species, threatened species, rare species, species proposed for listing, species under review for listing, and species of special interest) that may be located within the potential disturbance area of the project, a statement of the findings of the investigation, and a copy of any document produced as a result of the investigation.

As part of the ecological study completed for the Project, a coordination letter was submitted to the USFWS Ohio Ecological Services Field Office seeking technical assistance on the Project for potential impacts to threatened or endangered species. The September 28, 2023 response letter from the USFWS (see Appendix C) indicated that due to the Project type, size, and location, USFWS does not anticipate adverse effects to any federally endangered, threatened, proposed, or candidate species.

A coordination letter was submitted to the Ohio Department of Natural Resources ("ODNR") Division of Wildlife ("DOW") Ohio Natural Heritage Program ("ONHP") and the ODNR - Office of Real Estate seeking an environmental review of the proposed Project for potential impacts on state-listed and federally-listed

threatened or endangered species. Correspondence from ODNR's DOW/OHNP and the ODNR – Office of Real Estate was received on October 31, 2023 (see Appendix C).

According to the ODNR-DOW, the Project is within the range of the Indiana bat, northern long-eared bat, little brown bat, and tricolored bat. ODNR commented that the Project is in the vicinity of records for the little brown bat. ODNR recommends cutting between October 1 and March 31. Based on a desktop survey for caves, mines, and other potential openings, no winter hibernacula were identified within 0.25 mile of the Project (See Appendix D). No tree clearing is anticipated as part of the Project. Therefore, no additional coordination with ODNR regarding bat species is required.

The ODNR-DOW indicated that the Project is within the range of two fish species. Due to no in-water work and habitat, these species are not anticipated to be impacted by the Project.

In addition, the ODNR lists the project in the range of the northern harrier, a state endangered species. Based on the ecological survey, suitable grassland habitat for the northern harrier is not located in the Project Area. Therefore, the Project is not anticipated to impact this species.

B(10)(f) Areas of Ecological Concern

Provide a description of the applicant's investigation concerning the presence or absence of areas of ecological concern (including national and state forests and parks, floodplains, wetlands, designated or proposed wilderness areas, national and state wild and scenic rivers, wildlife areas, wildlife refuges, wildlife management areas, and wildlife sanctuaries) that may be located within the potential disturbance area of the project, a statement of the findings of the investigation, and a copy of any document produced as a result of the investigation.

The ODNR-DOW response indicated that a mussel bed, Rock Mill Lake Wildlife Area, and Lange Easement – Appalachia Ohio Alliance are areas of ecological concern reported as occurring within one mile of the Project Area. The exact location of the mussel bed was not provided, but it is likely located along the Hocking River approximately 0.6 mile to the north. Rock Mill Lake Wildlife Area is located approximately 0.8 mile to the northwest of the Project. The Appalachia Ohio Alliance easement is located adjacent to the north of the customer property. In addition, an inactive gravel mine currently managed as Hunters Run Conservation District, a structure reservoir, is located approximately 0.25 mile west of the Project. None of the areas of ecological concern will be impacted by the Project.

Correspondence received from the USFWS indicated that there are no federal wilderness areas, wildlife refuges, or designated critical habitat in the Project vicinity (see Appendix D).

FEMA Flood Insurance Rate Maps were consulted to identify any floodplains/flood hazard areas that have been mapped in the Project Area (specifically, map number **39045C0230G**). Based on these maps, no mapped FEMA floodplains are located in the Project area.

Wetland and stream delineation field surveys were completed within the Project area by the Company's consultant in October 2023. Two wetlands, no streams, seven upland drainage features, and five open water

Ohio Power Company

features were identified in the ecological survey area (see Appendix D). No impacts to these features are anticipated as a result of the Project.

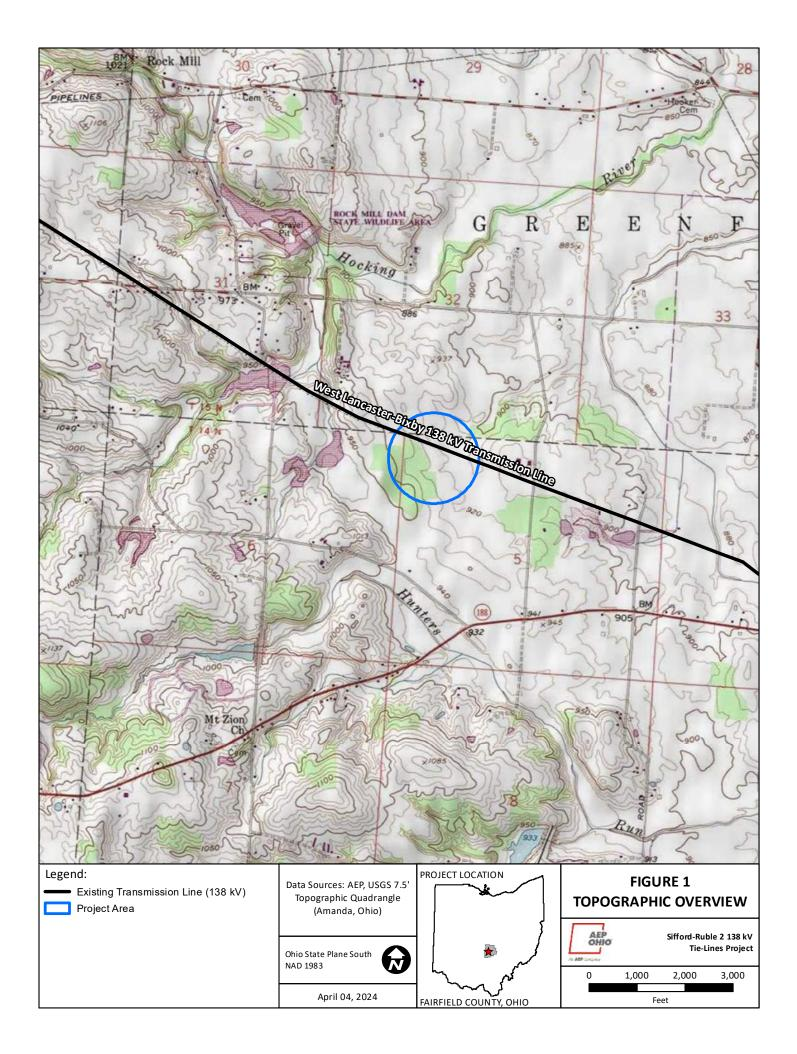
B(10)(g) Unusual Conditions

Provide any known additional information that will describe any unusual conditions resulting in significant environmental, social, health, or safety impacts.

To the best of the Company's knowledge, no unusual conditions exist that would result in significant environmental, social, health, or safety impacts.

Appendix A

Project Maps



Approved West Lancaster-Bixby 138 kV Extension (OPSB Case No. 22-0155-EL-BNR)

Approved Sifford – Ruble 138kV Tie Lines (OPSB Case Number 22-0153-EL-BNR)

Non-Jurisdictional **Customer Distribution Substation**

Aproved Sifford Station (OPSB Case No. 21-0860-EL-BLN)

West Lancaster-Bixby 138 ky Transmission Line

Proposed Centerline Project Area (Customer Property) Existing Transmission Line (138 kV) Approved Sifford Station Approved Transmission Line

Substation


Non-Jurisdictional Customer Distribution Parcel Boundary

Imagery Source: ESRI World Imagery 2023

Ohio State Plane South $\overline{\mathbf{N}}$ NAD 1983

April 04, 2024





Appendix B

PJM Slides



Need Number: AEP-2023-OH078

Process Stage: Need 10/20/2023

Project Driver:

Customer Service

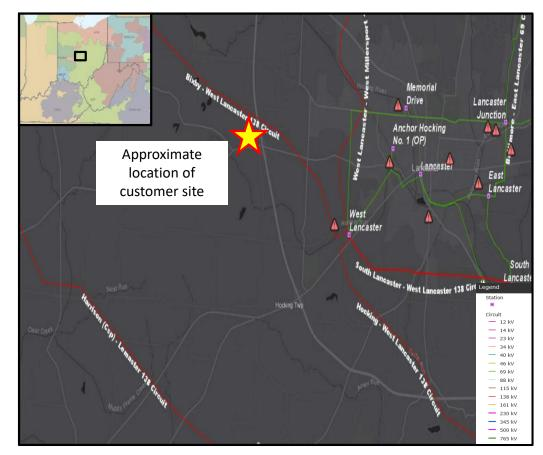
Specific Assumption Reference:

AEP Connection Requirements for the AEP Transmission System (AEP Assumptions Slide 12)

Problem Statement:

- A customer has requested additional transmission service in Lancaster Ohio, near Sifford station.
- Initial project build out supplemental number is s2527.
- The incremental projected demand for the site is 96 MW, bringing the total load for the customer's site to 196 MW.
- Customer requested in-service date of 09/30/2024.

AEP Transmission Zone M-3 Process Columbus, Ohio





Need Number: AEP-2023-OH078

Process Stage: Solutions Meeting 03/15/2024

Previously Presented: Needs Meeting 10/20/2023

Project Driver: Customer Service

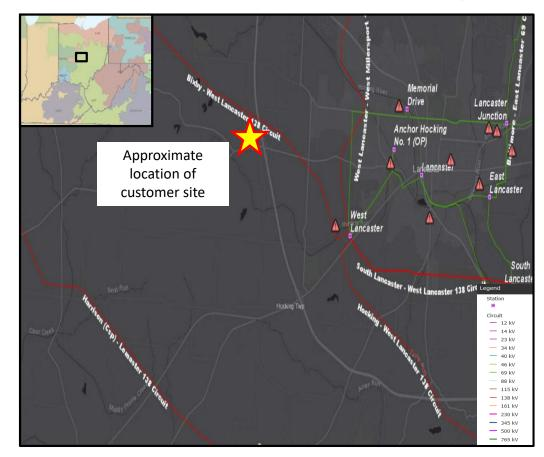
Specific Assumption Reference:

AEP Connection Requirements for the AEP Transmission System (AEP Assumptions Slide 12)

Problem Statement:

- A customer has requested additional transmission service in Lancaster Ohio, near Sifford station.
- Initial project build out supplemental number is s2527.
- The incremental projected demand for the site is 96 MW, bringing the total load for the customer's site to 196 MW.
- Customer requested in-service date of 09/30/2024.

AEP Transmission Zone M-3 Process Lancaster, Ohio





AEP Transmission Zone M-3 Process Lancaster, Ohio

Need Number: AEP-2023-OH078

Process Stage: Solutions Meeting 03/15/2024

Proposed Solution:

- Sifford Station: Sifford station will be built out to accomodate two new 138 kV feeds to the customer. This will include the installation of 4-3000A 40kA 138 kV circuit breakers and associated equipment. Estimated Cost: \$6.373M
- Sifford Ruble #2 138 kV Feed A: Install 138 kV line extension from AEP's Sifford station to serve the customer's station located just south of the Sifford station. Estimated Cost: \$2.948M
- Sifford Ruble #2 138 kV Feed B: Install a second 138 kV line from AEP's Sifford station to serve the customer's station located just south of the Sifford station to meet customer's redundancy requirements at the site. Estimated Cost: \$0M (fully reimbursable)

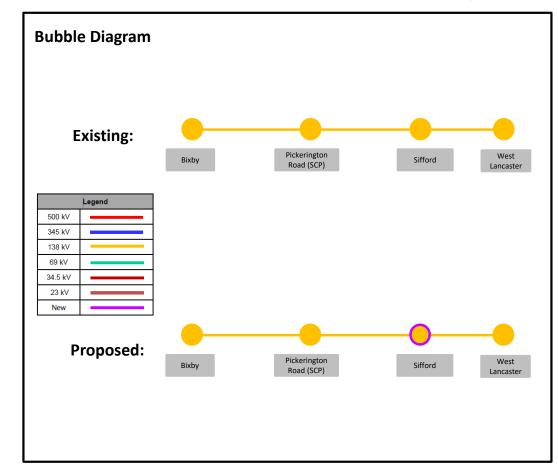
Total Estimated Cost: \$9.322M

Alternatives Considered:

Given the location of the request on the customer's site near Sifford station no other alternative was considered.

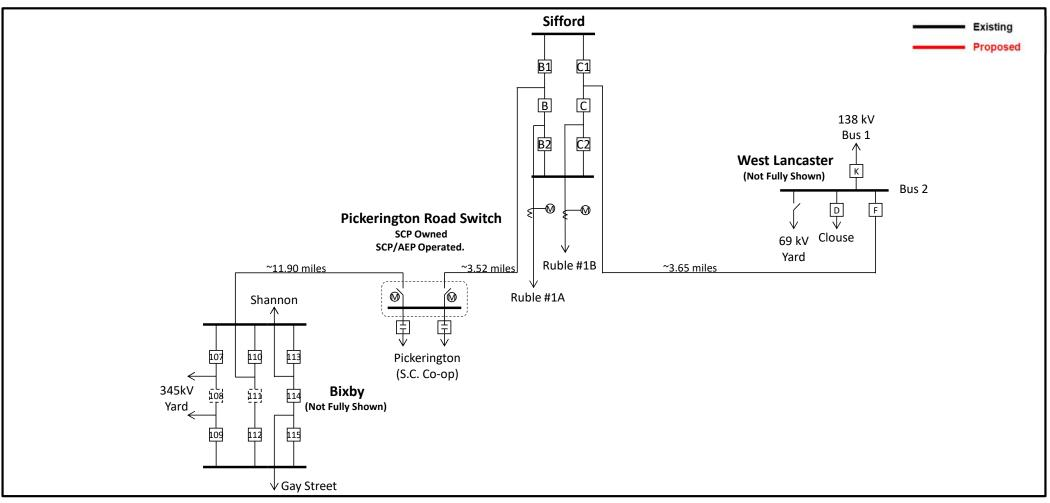
Projected In-Service: 09/30/2024

Projected Status: Engineering Model: 2028 RTEP



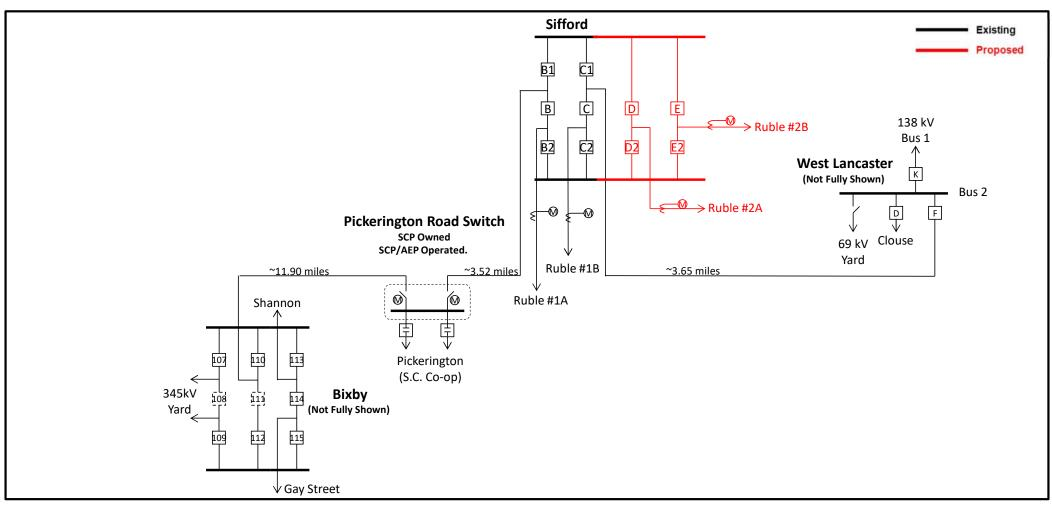


AEP Transmission Zone M-3 Process Lancaster, Ohio





AEP Transmission Zone M-3 Process Lancaster, Ohio



Appendix C

Agency Coordination



In reply, refer to 2021-FAI-52259

October 11, 2023

Ryan Weller Weller & Associates, Inc. 1395 W. Fifth Ave. Columbus, OH 43212 rweller@wellercrm.com

RE: Sifford-Ruble 2a Transmission Lines Project, Greenfield Township, Fairfield County, Ohio

Dear Mr. Weller:

This letter is in response to the correspondence received October 4, 2023 regarding the proposed Sifford-Ruble 2a Transmission Lines Project, Greenfield Township, Fairfield County, Ohio. We appreciate the opportunity to comment on this project. The comments of the Ohio State Historic Preservation Office (SHPO) are made pursuant to Section 149.53 of the Ohio Revised Code and the Ohio Power Siting Board rules for siting this project (OAC 4906-4 & 4906-5). The comments of the Ohio SHPO are also submitted in accordance with the provisions of Section 106 of the National Historic Preservation Act of 1966, as amended (54 U.S.C. 306108 [36 CFR 800]).

The following comments pertain to the letter report titled *Cultural Resource Management Review for the Sifford-Ruble 21 Transmission Lines in Greenfield Township, Fairfield County, Ohio* by Ryan J. Weller (Weller & Associates, Inc. 2023).

A literature review was completed as part of the investigations. Fifteen (15) previously identified archaeological sites are located within in the project area, Ohio Archaeological Inventory (OAI) #33FA1951, 33FA2348-33FA2350, 33FA2355-33FA2357, 33FA2359-33FA2362, and 33FA2369-33FA2372. All of the sites were previously determined not eligible for listing in the National Register of Historic Places (NRHP). The entirety of the project area is also under active development from a previously coordinated JobsOhio project and, therefore, all of the sites are likely destroyed. Our office agrees no additional archaeological survey is needed. No additional architecture resources 50 years old or older are located within the Area of Potential Effect (APE).

Based on the information provided, we continue to agree the project as proposed will have no effect on historic properties. No further coordination with this office is necessary, unless the project changes or unless new or additional historic properties are discovered during implementation of this project. In such a situation, this office should be contacted. If you have any questions, please contact me at (614) 298-2022, or by e-mail at <u>khorrocks@ohiohistory.org</u>. Thank you for your cooperation.

Sincerely,

Krista Horrocks, Project Reviews Manager Resource Protection and Review

RPR Serial No: 1100089





MIKE DEWINE, GOVERNOR

MARY MERTZ, DIRECTOR

Office of Real Estate Tara Paciorek, Chief 2045 Morse Road – Bldg. E-2 Columbus, OH 43229 Phone: (614) 265-6661 Fax: (614) 267-4764

October 31, 2023

Aaron Kwolek Stantec Consulting Services Inc. 10200 Alliance Road, Suite 300 Cincinnati, Ohio 45242-4754

Re: 23-1158_Sifford-Ruble Phase 2

Project: The proposed project involves building out the existing Sifford 138 kV substation yard by installing 4 circuit breakers (CBs D, D1, E and E2) to accommodate two approximately 0.25-mile long single circuit 138 kV transmission lines.

Location: The proposed project is located in Hocking Township, Fairfield County, Ohio.

The Ohio Department of Natural Resources (ODNR) has completed a review of the above referenced project. These comments were generated by an inter-disciplinary review within the Department. These comments have been prepared under the authority of the Fish and Wildlife Coordination Act (48 Stat. 401, as amended; 16 U.S.C. 661 et seq.), the National Environmental Policy Act, the Coastal Zone Management Act, Ohio Revised Code and other applicable laws and regulations. These comments are also based on ODNR's experience as the state natural resource management agency and do not supersede or replace the regulatory authority of any local, state, or federal agency nor relieve the applicant of the obligation to comply with any local, state, or federal laws or regulations.

Natural Heritage Database: The Natural Heritage Database has the following data within one mile of the project area:

Mussel bed

The review was performed on the specified project area as well as an additional one-mile radius. Records searched date from 1980. Features searched include locations of rare and endangered plants and animals determined to be of value to the conservation of their species, high quality plant communities, animal breeding assemblages, and outstanding geological features.

The feature listed above is not recorded within the boundaries of the specified project area. However, please note that Ohio has not been completely surveyed and we rely on receiving information from many sources. Therefore, a lack of records for an area is not a statement that rare species or unique features are absent from that area. Fish and Wildlife: The Division of Wildlife (DOW) has the following comments.

The DOW recommends that impacts to streams, wetlands and other water resources be avoided and minimized to the fullest extent possible, and that Best Management Practices be utilized to minimize erosion and sedimentation.

The project is within the vicinity of records for the little brown bat (*Myotis lucifugus*), a state endangered species. Because presence of state endangered bat species has been established in the area, summer tree cutting is not recommended, and additional summer surveys would not constitute presence/absence in the area. However, limited summer tree cutting inside this buffer may be acceptable after further consultation with DOW (contact Eileen Wyza at Eileen.Wyza@dnr.ohio.gov).

In addition, the entire state of Ohio is within the range of the Indiana bat (*Myotis sodalis*), a state endangered and federally endangered species, the northern long-eared bat (*Myotis septentrionalis*), a state endangered and federally endangered species, the little brown bat (*Myotis lucifugus*), a state endangered species, and the tricolored bat (*Perimyotis subflavus*), a state endangered species. During the spring and summer (April 1 through September 30), these bat species predominately roost in trees behind loose, exfoliating bark, in crevices and cavities, or in the leaves. However, these species are also dependent on the forest structure surrounding roost trees. The DOW recommends tree cutting only occur from October 1 through March 31, conserving trees with loose, shaggy bark and/or crevices, holes, or cavities, as well as trees with DBH ≥ 20 if possible.

The DOW also recommends that a desktop habitat assessment is conducted, followed by a field assessment if needed, to determine if a potential hibernaculum is present within the project area. Direction on how to conduct habitat assessments can be found in the current USFWS "<u>RANGE-WIDE INDIANA BAT & NORTHERN LONG-EARED BAT SURVEY GUIDELINES</u>." If a habitat assessment finds that a potential hibernaculum is present within 0.25 miles of the project area, please send this information to Eileen Wyza for project recommendations. If a potential or known hibernaculum is found, the DOW recommends a 0.25-mile tree cutting and subsurface disturbance buffer around the hibernaculum entrance, however, limited summer or winter tree cutting may be acceptable after consultation with the DOW. If no tree cutting or subsurface impacts to a hibernaculum are proposed, this project is not likely to impact these species.

The project is within the range of the northern brook lamprey (*Ichthyomyzon fossor*), a state endangered fish, and the popeye shiner (*Notropis ariommus*), a state endangered fish. The DOW recommends no in-water work in perennial streams from March 15 through June 30 to reduce impacts to indigenous aquatic species and their habitat. If no in-water work is proposed in a perennial stream, this project is not likely to impact these or other aquatic species.

The project is within the range of the northern harrier (*Circus hudsonius*), a state endangered bird. This is a common migrant and winter species. Nesters are much rarer, although they occasionally breed in large marshes and grasslands. Harriers often nest in loose colonies. The female builds a nest out of sticks on the ground, often on top of a mound. Harriers hunt over grasslands. If this type of habitat will be impacted, construction should be avoided in this habitat during the species' nesting period of April 15 through July 31. If this habitat will not be impacted, this project is not likely to impact this species.

Due to the potential of impacts to federally listed species, as well as to state listed species, we recommend that this project be coordinated with the US Fish & Wildlife Service.

Water Resources: The Division of Water Resources has the following comment.

The <u>local floodplain administrator</u> should be contacted concerning the possible need for any floodplain permits or approvals for this project.

ODNR appreciates the opportunity to provide these comments. Please contact Mike Pettegrew at <u>mike.pettegrew@dnr.ohio.gov</u> if you have questions about these comments or need additional information.

Mike Pettegrew Environmental Services Administrator

United States Department of the Interior



FISH AND WILDLIFE SERVICE

Ecological Services 4625 Morse Road, Suite 104 Columbus, Ohio 43230 (614) 416-8993 / FAX (614) 416-8994



September 28, 2023

Project Code: 2023-0125348

Dear Aaron Kwolek:

The U.S. Fish and Wildlife Service (Service) received your recent correspondence requesting information about the subject proposal. We offer the following comments and recommendations to assist you in minimizing and avoiding adverse effects to threatened and endangered species pursuant to the Endangered Species Act of 1973 (16 U.S.C. 1531 et seq), as amended (ESA).

<u>Federally Threatened and Endangered Species</u>: Due to the project, type, size, and location, we do not anticipate adverse effects to federally endangered, threatened, or proposed species or proposed or designated critical habitat. If there are any project modifications during the term of this action, or additional information for listed or proposed species or their critical habitat becomes available, or if new information reveals effects of the action that were not previously considered, then please contact us for additional project review.

If you have questions, or if we can be of further assistance in this matter, please contact our office at (614) 416-8993 or <u>ohio@fws.gov</u>.

Sincerely,

Scott Hicks

Scott Hicks Acting Field Office Supervisor

Appendix D

Ecological Survey Report



Sifford-Ruble Phase 2 Project

Ecological Survey Report

Prepared for:

AEP Ohio Transmission Company, Inc. 8600 Smiths Mill Road New Albany, OH 43054

Prepared by:

Stantec Consulting Services, Inc. 10200 Alliance Rd, Suite 300 Blue Ash, OH 45242

November 29, 2023

This document entitled Ecological Survey Report, Sifford-Ruble Phase 2 Project was prepared by Stantec Consulting Services Inc. ("Stantec") for the account of AEP Ohio Transmission Company, Inc. Any reliance on this document by any third party is strictly prohibited. The material in it reflects Stantec's professional judgment in light of the scope, schedule and other limitations stated in the document and in the contract between Stantec and the Client. The opinions in the document are based on conditions and information existing at the time the document, Stantec did not verify information supplied to it by others. Any use which a third party makes of this document is the responsibility of such third party. Such third party agrees that Stantec shall not be responsible for costs or damages of any kind, if any, suffered by it or any other third party as a result of decisions made or actions taken based on this document.

Prepared by

(signature)

Cyrus Chastain

Reviewed by Kata Bomon

(signature)

Kate Bomar

Reviewed by _

Class & Bullor

(signature)

Aaron Kwolek

Table of Contents

1.0	INTRODUCTION
2.0 2.1	METHODS
2.2 2.3	STREAM DELINEATION
3.0 3.1 3.2 3.3 3.4	RESULTS 3 TERRESTRIAL HABITAT 3 WETLANDS 5 STREAMS 7 OPEN WATERS 7
3.4 3.5	RARE, THREATENED, OR ENDANGERED SPECIES HABITAT
4.0	CONCLUSIONS AND RECOMMENDATIONS
5.0	REFERENCES
LIST OF	TABLES
	. Vegetation Communities and Land Cover Types Found within the Sifford-Ruble Phase 2 Project Area, Fairfield County, Ohio
Table 3	5. Summary of NWI Disposition within Sifford-Ruble Phase 2 Project Area, Fairfield County, Ohio
Table 4	. Summary of Potential Federally Listed and Ohio State-Listed Species within the Sifford-Ruble Phase 2 Project Area, Fairfield County, Ohio
LIST OF	APPENDICES
Figure : Figure :	DIX AFIGURESA.11 - Project Location MapA.12 - Wetland and Waterbody Delineation MapA.23 - Habitat Assessment MapA.34 - Bat Hibernacula Desktop Study MapA.4
APPENI	DIX B AGENCY CORRESPONDENCE

	REPRESENTATIVE PHOTOGRAPHS	
	graphs	
APPENDIX D	DATA FORMS	D.1
	mination Data Forms	
ORAM Data Fa	prms	D.2

Introduction November 29, 2023

1.0 INTRODUCTION

AEP Ohio Transmission Company, Inc. (AEP) is proposing construction activities associated with the Sifford-Ruble Phase 2 Project (The Project). AEP plans build out the Sifford 138 kV substation yard by installing 4 circuit breakers (D, D1, E and E2) to accommodate two approximately 0.25-mile-long single circuit 138 kV transmission lines (Figure 1, Appendix A). The Project area was surveyed for wetlands, waterbodies, open water features, and potential threatened, endangered, and rare species habitat by Stantec Consulting Services Inc. (Stantec) biologists on October 3, 2023. The approximate locations of features located up to 50 feet outside of the Project area were also recorded during the field surveys, where landowner access was permitted. However, no data forms were collected on features that did not extend into the Project area. The approximate locations of these features are shown on the Figure 2 maps in Appendix A as "approximate" wetlands, streams (waterways), open waters, and upland drainage features.

Methods November 29, 2023

2.0 METHODS

2.1 WETLAND DELINEATION

Prior to completing the field surveys, a desktop review of the Project area was conducted using U.S. Geological Survey (USGS) topographic mapping, National Wetlands Inventory (NWI) maps, U.S. Department of Agriculture (USDA) Natural Resources Conservation Service (NRCS) soil survey data, and aerial imagery mapping. Stantec completed a wetland delineation study in accordance with the Corps of Engineers Wetlands Delineation Manual (USACE 1987), the Regional Supplement to the Corps of Engineers Wetland Delineation Manual: Midwest Region (Version 2.0) (USACE 2010). Wetland categories were classified using the Ohio Rapid Assessment Method (ORAM) for Wetlands Version 5.0 (Mack 2001).

2.2 STREAM DELINEATION

Streams that demonstrated a continuously defined channel (bed and bank), ordinary high-water mark (OHWM), and the disturbance of terrestrial vegetation were delineated within the Project area, per the protocols outlined in the USACE's Guidance on Ordinary High Water Mark Identification (Regulatory Guidance Letter, No. 05-05) (USACE 2005). Delineated streams were classified as ephemeral, intermittent, or perennial per definitions in the Federal Register/Vol. 67, No. 10 (USACE 2002) and determined as potential Waters of the U.S. (WOTUS) in reference to the current guidance per interpretation of WOTUS that is consistent with the pre-2015 regulatory regime (40 CFR 230.3(s)) (USEPA 2022). Functional assessment of streams identified within the Project area was based on completion of the Ohio Environmental Protection Agency's (OEPA) Headwater Habitat Evaluation Index (HHEI; OEPA 2020) and/or Qualitative Habitat Evaluation Index (QHEI; OEPA 2006) data forms. The centerline of each waterway and/or the OHWM of each waterway was identified and surveyed using a handheld sub-meter accuracy global positioning system (GPS) unit and mapped with geographic information system (GIS) software. Additionally, the locations of ponds/open water features and upland drainage features (which lacked a continuously defined bed and bank/OHWM) identified within the Project area were also recorded with a sub-meter accuracy GPS unit during the field surveys.

2.3 RARE SPECIES

Prior to conducting the field surveys, Stantec contacted the Ohio Department of Natural Resources (ODNR) and the U.S. Fish and Wildlife Service (USFWS) for information regarding rare, threatened, or endangered species and their habitats of concern within the vicinity of the Project area (Appendix B – Agency Correspondence). To assess potential impacts to rare, threatened, or endangered species, Stantec scientists conducted a pedestrian reconnaissance of the proposed Project area, collected information on existing habitats within the Project area, and assessed the potential for these habitats to be used by federally listed or state-listed species that have the potential to occur within Fairfield County.

Results November 29, 2023

3.0 RESULTS

3.1 TERRESTRIAL HABITAT

Stantec completed field surveys for threatened and endangered species or their habitats on October 3, 2023. Figure 3 (Appendix A) shows the vegetation communities/habitats and land cover types identified within the Project area and the locations of any identified rare, threatened, or endangered species habitat observed within the Project area during the time of the habitat assessment surveys. Representative photographs of the vegetation communities/habitats and land cover types identified within the Project area are included in Appendix C of this report (photo locations are shown on Figure 3, Appendix A). Information regarding the vegetation communities/habitats/land cover types identified within the Project area is provided in Table 1.

Table 1. Vegetation Communities and Land Cover Types Found within the Sifford-Ruble
Phase 2 Project Area, Fairfield County, Ohio

Vegetation Communities and Land Cover Types within the Project Area	and Land Cover Types within the Project Area			
New Field	Extreme Disturbance/Ruderal Community (dominated by planted non-native species, opportunistic invaders, and/or native highly tolerant taxa). Common plant species included Canadian horseweed (Conzya canadensis), chicory (Cichorium intybus), Japanese bristlegrass (Setaria faberi), yellow foxtail (Setaria pumila), Canada thistle (Cirsium arvense), barnyardgrass (Echinochloa crus-galli), and Johnsongrass (Sorghum halepense).	No	5.44	
Maintained Lawn	Extreme Disturbance/Ruderal Community (dominated by planted non-native species, opportunistic invaders, and/or native highly tolerant taxa). Common plant species included white clover (<i>Trifolium repens</i>), Canada thistle, Japanese bristlegrass, Queen Anne's lace (<i>Daucus carota</i>), and common dandelion (<i>Taraxacum</i> officinale).	No	2.80	
Existing Gravel Area	Extreme Disturbance/existing paved road or other paved area (little to no vegetation is present in these habitats).	No	1.82	

ECOLOGICAL SURVEY REPORT, SIFFORD-RUBLE PHASE 2 PROJECT

Results November 29, 2023

Vegetation Communities and Land Cover Types within the Project Area	Degree of Human-Related Ecological Disturbance	Unique, Rare, or High Quality?	Approximate Acreage Within Project Area
Industrial Land	Extreme Disturbance/Ruderal Community (little to no vegetation is present in these habitats). Common plant species included Canada goldenrod (Solidago canadensis), Canadian horseweed, and Japanese bristlegrass.	No	6.25
Active Construction Area	Extreme Disturbance/Ruderal Community (little to no vegetation is present in these habitats). No plants were observed within the active construction site.	No	21.73
Palustrine Emergent Wetland	Moderate Disturbance/Natural Community (dominated by native herbaceous species and/or opportunistic invaders). Common plant species included narrowleaf cattail (Typha angustifolia), rice cutgrass (Leersia oryzoides), and barnyardgrass.	No	0.41
		TOTAL	38.45

ECOLOGICAL SURVEY REPORT, SIFFORD-RUBLE PHASE 2 PROJECT

Results November 29, 2023

3.2 WETLANDS

Stantec completed field surveys for wetlands within the Project area on October 3, 2023. As a result of the field surveys, Stantec identified two wetlands within the Project area. Figure 2 (Appendix A) shows the locations of the wetlands identified by Stantec within the Project area. Representative photographs of the wetlands identified within the Project area are included in Appendix C of this report (photo locations are shown on Figure 2, Appendix A). Completed wetland determination data forms and ORAM data forms are included in Appendix D. Information regarding the Cowardin classification and ORAM categories of the wetlands identified within the Project area is provided in Table 2. A summary of the disposition of NWI-mapped wetlands within the Project area is provided in Table 3.

	Loc	ation				С	RAM	Nearest	Existing	Proposed		Proposed	d Impacts
Wetland ID	Latitude	Longitude	Isolated?1	Habitat Type²	Delineated Area (acre)	Score	Category	Proposed Structure Number	Structure Number in Wetland	Structure Number in Wetland	Structure Installation Method	Temporary Matting Area (acre)	Permanent Impact Area (acre)
Wetland 1	39.727096	-82.68708	No	PEM ³	0.34	15	1	TBD⁴	N/A	TBD⁴	TBD⁴	TBD4	TBD⁴
Wetland 2	39.726862	-82.687655	No	PEM ³	0.07	18	1	TBD⁴	N/A	TBD⁴	TBD ⁴	TBD ⁴	TBD⁴
				TOTAL	0.41						TOTAL	TBD⁴	TBD4
¹ Preliminary jurisdicti	¹ Preliminary jurisdictional determinations were made in concurrence with the U.S. Supreme Court decision following Rapanos v United States, prior to the establishment of the Navigable Waters Protection Rule.												

²Wetland classification is based on Cowardin et al. (1979).

³PEM = Palustrine Emergent Wetland

4TBD = To be determined. Impact information and/or structure installation method is unknown at this time.

ECOLOGICAL SURVEY REPORT, SIFFORD-RUBLE PHASE 2 PROJECT

Results November 29, 2023

Table 3. Summary of NWI Disposition within Sifford-Ruble Phase 2 Project Area, FairfieldCounty, Ohio

NWI Code	NWI Description	Figure 2 Page Number	Related Field Inventoried Resource(s)	Comments
PUBGx	Palustrine Unconsolidated bottom Intermittently exposed excavated	1	Open Water 3	Open Water 3 was delineated within the Project area. Representative photographs area available in Appendix C.

Results November 29, 2023

3.3 STREAMS

Stantec completed field surveys for streams (waterways) within the Project area on October 3, 2023. No streams were identified within the Project area. However, seven manmade upland drainage features were identified during field surveys. Figure 2 (Appendix A) shows the locations of manmade upland drainage features identified by Stantec within the Project area and Representative photographs are included in Appendix C of this report (photo locations are shown on Figure 2, Appendix A).

3.4 OPEN WATERS

Five open water features were identified within the Project area during Stantec's October 3, 2023, site visit. Representative photographs of the open water features are included in Appendix C.

Results November 29, 2023

3.5 RARE, THREATENED, OR ENDANGERED SPECIES HABITAT

Table 4. Summary of Potential Federally Listed and Ohio State-Listed Species within the Sifford-Ruble Phase 2 Project Area, Fairfield County, Ohio

Common Name/ Scientific Name	State Listed Status1,2	Federally Listed Status1,3	Typical Habitat Habitat Observed Agency Comments (Appendix B)		Agency Comments (Appendix B)	Potential Impacts and Avoidance Dates
				Fish		
Northern Brook Lamprey/ Ichthyomyzon fossor	E	N/A	Adult lampreys are found in clear brooks with fast flowing water and sand or gravel bottoms. Juveniles are found in slow moving water buried in soft substrate in medium to large streams (ODNR 2018).		ODNR – The Project is within the range of the northern brook lamprey. The DOW recommends no in-water work in perennial stream from March 15 through June 30 to reduce impacts to indigenous aquatic species and their habitat. If no in-water work is proposed in perennial streams, this Project is not likely to impact this species. USFWS - No comments received.	No suitable habitat was observed within the Project area. Additionally, no in-water work in perennial streams is proposed by AEP. Therefore, impacts to this species are not anticipated and avoidance dates are not applicable.
					ODNR - The Project is within the range of the popeye shiner. The	
Popeye Shiner/Notropis ariommus	E	N/A	Habitat includes warm, relatively clear flowing waters of large creeks and small to medium rivers; typically, they occur in runs, backwaters near appreciable current, the head of pools, and are closely associated with gravel substrate (NatureServe 2023).	No suitable habitat was observed within the Project area.	DOW recommends no in-water work in perennial stream from March 15 through Jun 30 to reduce impacts to indigenous aquatic species and their habitat. If no in-water work is proposed in perennial streams, this Project is not likely to impact this species.	No suitable habitat was observed within the Project area. Additionally, no in-water work in perennial streams is proposed by AEP. Therefore, impacts to this species are not anticipated and avoidance dates are not applicable.
					USFWS – No comments received.	
				Birds		
Northern Harrier/Circus hudsonius	E	N/A	Harriers hunt low over grasslands, with wings held in a distinctive dihedral (V-shape). This is a common migrant and winter species; nesters are much rarer, although they occasionally breed in large marshes and grasslands (ODNR 2018). Northern harriers appear to be associated with large tracts of undisturbed habitat. They are uncommon in blocks of contiguous grassland less than 100 hectares (Slater and Rock 2005).	No suitable nesting habitat was observed within the Project area.	grasslands. Harriers often nest in losse colonies. The female builds a nest out of sticks on the ground, often on top of a mound. Harriers hunt over grasslands. If this type of habitat will be impacted, construction should be avoided in this habitat during the species' nesting period of April 15 through July 31. If this habitat will not be impacted, this Project is not likely to impact this species.	Northern harriers require large tracts of wetlands and/or grasslands that are 100 hectares (247 acres) or more for suitable breeding/nesting habitat (Slater and Rock 2005). No suitable nesting habitat (large tracts of wetlands and/or grasslands) were observed within the Project area. Therefore, no impacts are anticipated, and avoidance dates are not applicable.
					USFWS - No comments received.	
				Mammals		
Indiana Bat/Myotis sodalis	E	E	The Indiana bat is likely distributed over the entire State of Ohio, though not uniformly. This species generally forages in openings and edge habitats within upland and floodplain forest, but they also forage over old fields and pastures (Brack et al. 2010). Natural roost structures include trees (live or dead) with exfoliating bark, and exposure to solar radiation. Other important factors for roost trees include relative location to other trees, a permanent water source and foraging areas; Dead trees are preferred as maternity roosts; however, live trees are often used as secondary roosts depending on microclimate conditions (USFWS 2007; USFWS 2023b). Roosts have also occasionally been found to consist of cracks and hollows in trees, utility poles, buildings, and bat boxes. Primarily use caves for hibernacula, although are also known to hibernate in abandoned underground mines (Brack et al. 2010).	No potentially suitable foraging or roosting habitat was observed within the Project area.	ODNR – The entire state of Ohio is within the range of the Indiana bat. The ODNR recommends tree cutting only occurs from October 1 through March 31, conserving trees with loose, shaggy bark and/or crevices, holes, or cavities, as well as trees with diameter at breast height (dbh) ≥ 20 if possible. In addition, ODNR recommends a desktop habitat assessment is conducted, followed by a field assessment if needed, to determine if there are potential hibernacula present within the Project area. If a habitat assessment finds that potential hibernacula are present within 0.25 miles of the Project area, please send this information to the ODNR for project recommendations. USFWS - No comments received.	No potentially suitableforaging or roosting habitat was observed within the Project area. If any summer tree clearing is required, AEP will proceed accordingly with agency recommendations to avoid impacts to this species. Additionally, a desktop bat hibernacula habitat assessment was completed by Stantec. No abandoned or active underground mines or karst features were identified within the Project area or within 0.25 miles of it as part of the desktop assessment (Figure 4, Appendix A). No underground openings, caves, or any other potentially suitable bat hibernacula were observed within the Project area during the field surveys completed by Stantec.

Results November 29, 2023

Common Name/ Scientific Name	State Listed Status1,2	Federally Listed Status1,3	Typical Habitat	Habitat Observed	Agency Comments (Appendix B)	Potential Impacts and Avoidance Dates
Northern Long-eared Bat/Myotis septentrionalis	E	E	The northern long-eared bat is found throughout Ohio. This species generally forages in forested habitat and openings in forested habitat and utilizes cracks, cavities, and loose bark within live and dead trees, as well as buildings as roosting habitat (Brack et al. 2010; USFWS 2020). The species utilizes caves and abandoned mines as winter hibernacula. Various sized caves are used providing they have a constant temperature, high humidity, and little to no air current (Brack et al. 2010).	No potentially suitable foraging or roosting habitat was observed within the Project area.	ODNR – The entire state of Ohio is within the range of the northern long-eared bat. The ODNR recommends tree cutting only occurs from October 1 through March 31, conserving trees with loose, shaggy bark and/or crevices, holes, or cavities, as well as trees with diameter at breast height (dbh) ≥ 20 if possible. In addition, ODNR recommends a desktop habitat assessment is conducted, followed by a field assessment if needed, to determine if there are potential hibernacula present within the Project area. If a habitat assessment finds that potential hibernacula are present within 0.25 miles of the Project area, please send this information to the ODNR for project recommendations. USFWS - No comments received.	No potentially suitableforaging or roosting habitat was observed within the Project area. If any summer tree clearing is required, AEP will proceed accordingly with agency recommendations to avoid impacts to this species. Additionally, a desktop bat hibernacula habitat assessment was completed by Stantec. No abandoned or active underground mines or karst features were identified within the Project area or within 0.25 miles of it as part of the desktop assessment (Figure 4, Appendix A). No underground openings, caves, or any other potentially suitable bat hibernacula were observed within the Project area during the field surveys completed by Stantec.
Little Brown Bat/Myotis lucifugus	E	N/A	The little brown bat is found throughout Ohio. This species seems to prefer to forage over water but also forages among trees in rather open areas (Harvey et al. 1999). During summer, it typically inhabits buildings, attics, church belfries, barns and outbuildings, and occasionally more natural habitats such as sloughing bark of a dead tree. During summer, two types of roosts are utilized: day roosts and night roosts. Day roosts are the maternity colony roost, while little brown bats often roost in other areas where they rest and congregate to digest their food in between foraging bouts. In Ohio, this species typically utilizes caves and mines as hibernacula, although at least one hibernaculum was found to be located in an attic of an old building (Brack et al. 2010).		 ODNR – The Project is within the vicinity of records of the little brown bat. Because presence of a state endangered bat species has been established in the area, summer tree cutting is not recommended, and additional summer surveys would not constitute presence/absence in the area. However, limited summer tree cutting inside this buffer may be acceptable after further consultation with ODNR. In addition, ODNR recommends a desktop habitat assessment is conducted, followed by a field assessment if needed, to determine if there are potential hibernacula present within the Project area. If a habitat assessment finds that potential hibernacula are present within 0.25 miles of the Project area, please send this information to the ODNR for project recommendations. USFWS – No comments received. 	No potentially suitableforaging or roosting habitat was observed within the Project area. If any summer tree clearing is required, AEP will proceed accordingly with agency recommendations to avoid impacts to this species. Additionally, a desktop bat hibernacula habitat assessment was completed by Stantec. No abandoned or active underground mines or karst features were identified within the Project area or within 0.25 miles of it as part of the desktop assessment (Figure 4, Appendix A). No underground openings, caves, or any other potentially suitable bat hibernacula were observed within the Project area during the field surveys completed by Stantec. Avoidance Dates: April 1 – September 30
Tri-colored Bat/Perimyotis subflavus	E	PE	The tricolored bat is found throughout Ohio. This species has been found to forage above and within a variety of habitats, including woodlands, agricultural fields, grassy areas, and over streamside vegetation (Sparks et al. 2011). Maternity colonies have often been found within clusters of dead leaves, hanging in trees. Maternity colonies have also been found in or on buildings. Little is known of male tri-colored bats in summer, but it is thought that they are probably solitary and spend their days in similar situations, as well as crevices, caves and mines (Brack et al. 2010). In Ohio, this species typically utilizes caves and mines as hibernacula, utilizing a variety of situations, including very cold areas near cave entrances to deeper passages that seem to be too warm for other species of bats (Brack et al. 2010).	No potentially suitable foraging or roosting habitat was observed within the Project area.	ODNR – The entire state of Ohio is within the range of the tricolored bat. The ODNR recommends tree cutting only occurs from October 1 through March 31, conserving trees with loose, shaggy bark and/or crevices, holes, or cavities, as well as trees with diameter at breast height (dbh) ≥ 20 if possible. In addition, ODNR recommends a desktop habitat assessment is conducted, followed by a field assessment if needed, to determine if there are potential hibernacula present within the Project area. If a habitat assessment finds that potential hibernacula are present within 0.25 miles of the Project area, please send this information to the ODNR for project recommendations. USFWS - No comments received.	No potentially suitableforaging or roosting habitat was observed within the Project area. If any summer tree clearing is required, AEP will proceed accordingly with agency recommendations to avoid impacts to this species. Additionally, a desktop bat hibernacula habitat assessment was completed by Stantec. No abandoned or active underground mines or karst features were identified within the Project area or within 0.25 miles of it as part of the desktop assessment (Figure 4, Appendix A). No underground openings, caves, or any other potentially suitable bat hibernacula were observed within the Project area during the field surveys completed by Stantec. Avoidance Dates: April 1 – September 30

²According to ODNR, State Listed Wildlife and Plant Species by County (ODNR 2023a). ³According to the USFWS Information for Planning and Consultation website (USFWS 2023a).

9

Conclusions and Recommendations November 29, 2023

4.0 CONCLUSIONS AND RECOMMENDATIONS

Stantec conducted a wetland and waterbodies delineation and a preliminary habitat assessment for threatened and endangered species within the Project area October 3, 2023. Two palustrine emergent wetlands totaling approximately 0.41 acres were identified within the Project area. Five open water features (ponds) were identified within the Project area. No USGS-named streams were identified within the Project area. See Table 2 and Table 4 for more information regarding the wetlands and streams identified within the Project area, respectively. Data forms for the identified wetland and stream features are provided in Appendix D and representative photographs of the wetlands and open waters identified within the Project area are provided in Appendix C.

The information provided by Stantec regarding wetland and open water feature boundaries is based on an analysis of the wetland and upland conditions present within the Project area at the time of the field work. The delineations were performed by experienced and qualified professionals using regulatory agency-accepted practices and sound professional judgment.

An ODNR Ohio Natural Heritage Program data request and environmental review request letter was sent to the ODNR Office of Real Estate on September 27, 2023. The ODNR Office of Real Estate response letter dated October 31, 2023 (Appendix B) states that the Natural Heritage Database has no records of any endangered species within one mile of the Project area.

Additionally, an ODNR search for unique ecological sites, scenic rivers, state nature preserves, wildlife areas, parks or forests, national wildlife refuges, and other protected natural areas indicated that a mussel bed occurs within a one-mile radius of the Project area. This feature is not located within the Project area and impacts are not anticipated.

According to the ODNR, the entire state of Ohio is within the range of the Indiana bat, northern long-eared bat, little brown bat, and the tricolored bat. Additionally, the Project is within the vicinity of records for the little brown bat. Because presence of an endangered bat species has been established in the area, summer tree clearing is not recommended, and additional summer surveys would not constitute presence/absence in the area. However, limited summer tree cutting inside this buffer may be acceptable after further consultation with ODNR.

The ODNR also recommended that a desktop habitat assessment be conducted, followed by a field assessment if needed, to determine if there are potential bat hibernacula present within 0.25 miles of the Project area. Stantec completed a desktop habitat desktop assessment in accordance with the 2023 Range-wide Indiana Bat and Northern Long-eared Bat Survey Guidelines (USFWS 2023b) utilizing available ODNR websites, including data on known abandoned or active mines (ODNR 2023b) and locations of known or suspected karst geology (ODNR 2023c). No abandoned or active underground mines or karst features were identified within the Project area or within 0.25 miles of it as part of the desktop assessment (Figure 4, Appendix A). No underground openings, caves, or any other potentially suitable bat hibernacula were observed

Conclusions and Recommendations November 29, 2023

within the Project area during the field surveys completed by Stantec. Therefore, no impacts to potential bat hibernacula are anticipated.

The Project is within the range of the state endangered northern brook lamprey and popeye shiner. However, there is no in-water work proposed in a perennial stream and. Therefore, this Project is not likely to impact these species. E

The Project is also within the range of the state endangered northern harrier. However, no suitable nesting habitat was identified within the Project area. Therefore, no impacts to this species are anticipated.

A technical assistance request letter was submitted to the USFWS on September 27, 2023. The USFWS response letter dated September 28, 2023, recommends that impacts to wetland and other water resources be avoided or minimized to the fullest extent possible, and that best management practices be utilized to minimize erosion and sedimentation (Appendix B).

The USFWS stated that due to the Project type, size, and location they do not anticipate adverse effects to any other federally endangered, threatened, or proposed species or proposed or designated critical habitat.

References November 29, 2023

5.0 **REFERENCES**

- Brack, Virgil Jr., Dale W. Sparks, John O. Whitaker Jr., Brianne L. Walters, and Angela Boyer. 2010. Bats of Ohio. Indiana State University Center for North American Bat Research and Conservation.
- Cowardin, L.M., V. Carter V., F.C. Golet, and E.T. LaRoe. 1979. Classification of Wetlands and Deepwater Habitats of the United States. U.S. Fish and Wildlife Service Report No. FWS/OBS/-79/31.Washington, D.C.
- Harvey, Michael J., J. Scott Altenbach, and Troy L. Best. 1999. Bats of the United States. Arkansas Game & Fish Commission, Little Rock, Arkansas. 64 pp.
- Mack, J.J. 2001. Ohio Rapid Assessment Method for Wetlands, Manual for Using Version 5.0. Ohio EPA Technical Bulletin Wetland/2001-1-1. Ohio Environmental Protection Agency, Division of Surface Water, 401 Wetland Ecology Unit, Columbus, Ohio.
- NatureServe. 2023. NatureServe Explorer: An online encyclopedia of life [web application]. Version 7.0. NatureServe, Arlington, VA. U.S.A. Available http://explorer.natureserve.org. Accessed November 2023.
- Ohio Department of Natural Resources (ODNR) Division of Wildlife. 2018. Species Guide Index. Available at http://wildlife.ohiodnr.gov/species-and-habitats/species-guide-index/. Accessed January 2020.
- ODNR Division of Wildlife. 2023a. State Listed Wildlife and Plant Species by County. Available at https://ohiodnr.gov/discover-and-learn/safety-conservation/aboutodnr/wildlife/documents-publications/wildlife-plants-county. Accessed November 2023.
- ODNR Division of Mineral Resources and Division of Geological Survey. 2023b. Mines of Ohio. Available online at ODNR Mines of Ohio Viewer (ohiodnr.gov). Accessed November 2023.
- ODNR Division of Geological Survey. 2023c. Karst Interactive Map. Available online at Karst Interactive Map Viewer (ohiodnr.gov). Accessed November 2023.
- Ohio Environmental Protection Agency (OEPA). 2006. Methods for Assessing Habitat in Flowing Waters: Using the Qualitative Habitat Evaluation Index (QHEI).
- OEPA. 2020. Field Methods for Evaluating Primary Headwater Streams in Ohio. Version 4.1. Ohio EPA Division of Surface Water, Columbus, Ohio. 130 pp.
- Slater, G.L. and C. Rock. 2005. Northern Harrier (Circus hudsonius) a technical conservation assessment. [Online]. USDA Forest Service, Rocky Mountain Region. Available: http://www.fs.fed.us/r2/projects/scp/assessments/northernharrier.pdf. Accessed November 2023.

References November 29, 2023


- Sparks, Dale W., Curtis J. Schmidt, and Jerry R. Choate. 2011. Bats of Kansas. Indiana State University Center for North American Bat Research and Conservation, Terre Haute, Indiana. 60 pp.
- U.S. Army Corps of Engineers (USACE), Environmental Laboratory. 1987. Corps of Engineers Wetlands Delineation Manual, Technical Report Y-87-1, U.S. Army Engineer Waterway Experiment Station, Vicksburg, Mississippi.
- USACE. 2002. Issuance of Nationwide Permits; Notice, 67 Fed. Reg. 10. January 15, 2002. Federal Register: The Daily Journal of the United States. Available at https://www.gpo.gov/fdsys/pkg/FR-2002-01-15/pdf/02-539.pdf.
- USACE. 2005. Guidance on Ordinary High Water Mark Identification (Regulatory Guidance Letter, No. 05-05). Available online at http://www.usace.army.mil/Portals/2/docs/ civilworks/RGLS/rgl05-05.pdf. Accessed November 2023.
- USACE. 2010. Regional Supplement to the Corps of Engineers Wetland Delineation Manual: Eastern Mountains and Piedmont Region (Version 2.0), ed. J. S. Wakeley, R. W. Lichvar, and C. V. Noble. ERDC/EL TR-10-16. Vicksburg, MS: U.S. Army Engineer Research and Development Center.
- U.S. Environmental Protection Agency (USEPA). 2022. 40 Code of Federal Regulations 230.3(s). Available at https://www.govinfo.gov/content/pkg/CFR-2005-title40-vol24/pdf/CFR-2005title40-vol24-sec230-3.pdf. Accessed November 2023.
- USFWS. 2007. Indiana bat (*Myotis sodalis*) draft recovery plan: First revision. U.S. Fish and Wildlife Service, Ft. Snelling, Minnesota. 258 pp.
- USFWS. 2020. Northern Long-eared Bat (Myotis septentrionalis). Available online at https://www.fws.gov/midwest/Endangered/mammals/nleb/nlebFactSheet.html. Accessed November 2023.
- USFWS. 2023a. Information for Planning and Consultation website. Available at https://ipac.ecosphere.fws.gov/. Accessed November 2023.
- USFWS. 2023b. 2023 Range-wide Indiana Bat and Northern Long-eared Bat Survey Guidelines, November 2023. Available at https://www.fws.gov/sites/default/files/documents/USFWS_Rangewide_IBat_%26_NLEB_Survey_Guidelines_2022.03.29.pdf. Accessed June 2023.


Appendix A FIGURES

A.1 FIGURE 1 – PROJECT LOCATION MAP

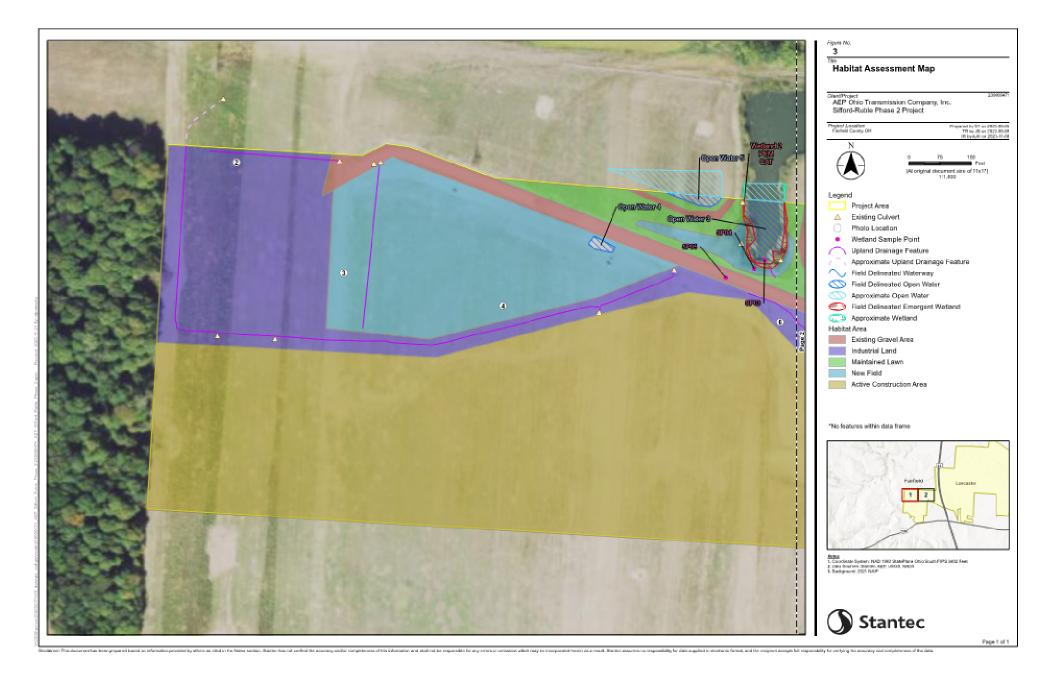


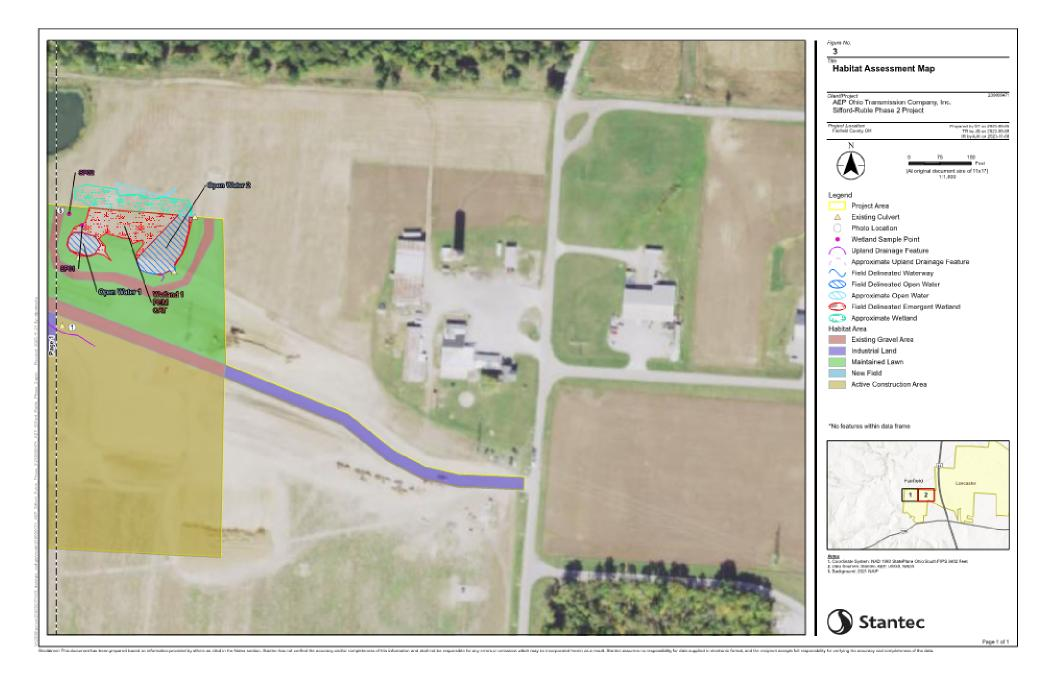
A.2 FIGURE 2 – WETLAND AND WATERBODY DELINEATION MAP



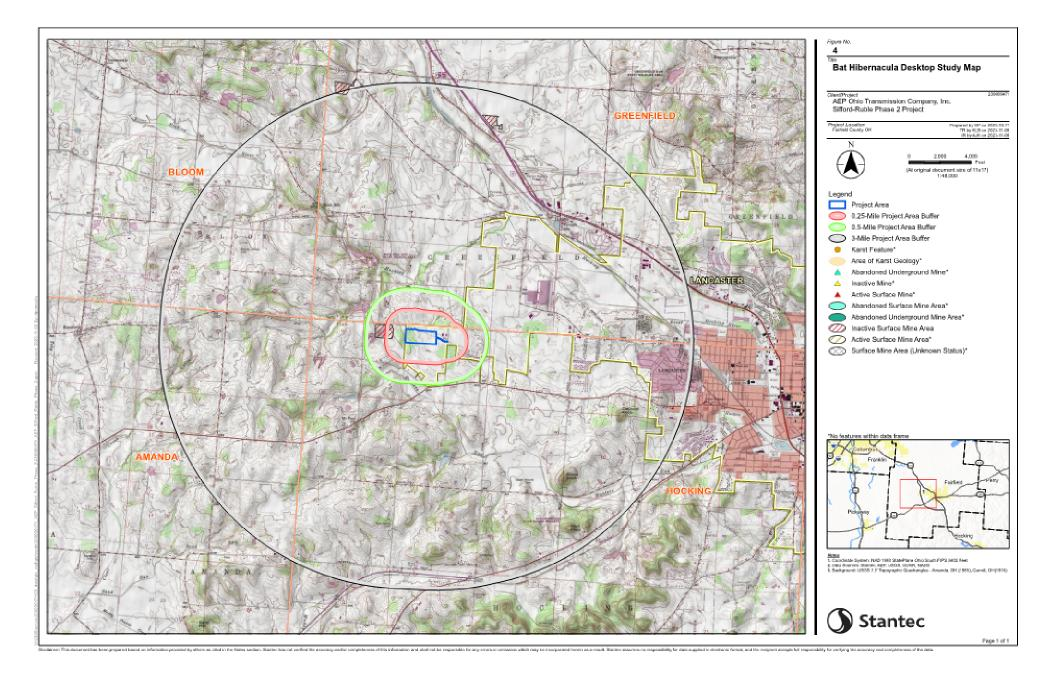


A.3 FIGURE 3 – HABITAT ASSESSMENT MAP





A.4 FIGURE 4 – BAT HIBERNACULA DESKTOP STUDY MAP



Agency Correspondence November 29, 2023

Appendix B AGENCY CORRESPONDENCE





MIKE DEWINE, GOVERNOR

MARY MERTZ, DIRECTOR

Office of Real Estate Tara Paciorek, Chief 2045 Morse Road – Bldg. E-2 Columbus, OH 43229 Phone: (614) 265-6661 Fax: (614) 267-4764

October 31, 2023

Aaron Kwolek Stantec Consulting Services Inc. 10200 Alliance Road, Suite 300 Cincinnati, Ohio 45242-4754

Re: 23-1158_Sifford-Ruble Phase 2

Project: The proposed project involves building out the existing Sifford 138 kV substation yard by installing 4 circuit breakers (CBs D, D1, E and E2) to accommodate two approximately 0.25-mile long single circuit 138 kV transmission lines.

Location: The proposed project is located in Hocking Township, Fairfield County, Ohio.

The Ohio Department of Natural Resources (ODNR) has completed a review of the above referenced project. These comments were generated by an inter-disciplinary review within the Department. These comments have been prepared under the authority of the Fish and Wildlife Coordination Act (48 Stat. 401, as amended; 16 U.S.C. 661 et seq.), the National Environmental Policy Act, the Coastal Zone Management Act, Ohio Revised Code and other applicable laws and regulations. These comments are also based on ODNR's experience as the state natural resource management agency and do not supersede or replace the regulatory authority of any local, state, or federal agency nor relieve the applicant of the obligation to comply with any local, state, or federal laws or regulations.

Natural Heritage Database: The Natural Heritage Database has the following data within one mile of the project area:

Mussel bed

The review was performed on the specified project area as well as an additional one-mile radius. Records searched date from 1980. Features searched include locations of rare and endangered plants and animals determined to be of value to the conservation of their species, high quality plant communities, animal breeding assemblages, and outstanding geological features.

The feature listed above is not recorded within the boundaries of the specified project area. However, please note that Ohio has not been completely surveyed and we rely on receiving information from many sources. Therefore, a lack of records for an area is not a statement that rare species or unique features are absent from that area. Fish and Wildlife: The Division of Wildlife (DOW) has the following comments.

The DOW recommends that impacts to streams, wetlands and other water resources be avoided and minimized to the fullest extent possible, and that Best Management Practices be utilized to minimize erosion and sedimentation.

The project is within the vicinity of records for the little brown bat (*Myotis lucifugus*), a state endangered species. Because presence of state endangered bat species has been established in the area, summer tree cutting is not recommended, and additional summer surveys would not constitute presence/absence in the area. However, limited summer tree cutting inside this buffer may be acceptable after further consultation with DOW (contact Eileen Wyza at Eileen.Wyza@dnr.ohio.gov).

In addition, the entire state of Ohio is within the range of the Indiana bat (*Myotis sodalis*), a state endangered and federally endangered species, the northern long-eared bat (*Myotis septentrionalis*), a state endangered and federally endangered species, the little brown bat (*Myotis lucifugus*), a state endangered species, and the tricolored bat (*Perimyotis subflavus*), a state endangered species. During the spring and summer (April 1 through September 30), these bat species predominately roost in trees behind loose, exfoliating bark, in crevices and cavities, or in the leaves. However, these species are also dependent on the forest structure surrounding roost trees. The DOW recommends tree cutting only occur from October 1 through March 31, conserving trees with loose, shaggy bark and/or crevices, holes, or cavities, as well as trees with DBH ≥ 20 if possible.

The DOW also recommends that a desktop habitat assessment is conducted, followed by a field assessment if needed, to determine if a potential hibernaculum is present within the project area. Direction on how to conduct habitat assessments can be found in the current USFWS "<u>RANGE-WIDE INDIANA BAT & NORTHERN LONG-EARED BAT SURVEY GUIDELINES</u>." If a habitat assessment finds that a potential hibernaculum is present within 0.25 miles of the project area, please send this information to Eileen Wyza for project recommendations. If a potential or known hibernaculum is found, the DOW recommends a 0.25-mile tree cutting and subsurface disturbance buffer around the hibernaculum entrance, however, limited summer or winter tree cutting may be acceptable after consultation with the DOW. If no tree cutting or subsurface impacts to a hibernaculum are proposed, this project is not likely to impact these species.

The project is within the range of the northern brook lamprey (*Ichthyomyzon fossor*), a state endangered fish, and the popeye shiner (*Notropis ariommus*), a state endangered fish. The DOW recommends no in-water work in perennial streams from March 15 through June 30 to reduce impacts to indigenous aquatic species and their habitat. If no in-water work is proposed in a perennial stream, this project is not likely to impact these or other aquatic species.

The project is within the range of the northern harrier (*Circus hudsonius*), a state endangered bird. This is a common migrant and winter species. Nesters are much rarer, although they occasionally breed in large marshes and grasslands. Harriers often nest in loose colonies. The female builds a nest out of sticks on the ground, often on top of a mound. Harriers hunt over grasslands. If this type of habitat will be impacted, construction should be avoided in this habitat during the species' nesting period of April 15 through July 31. If this habitat will not be impacted, this project is not likely to impact this species.

Due to the potential of impacts to federally listed species, as well as to state listed species, we recommend that this project be coordinated with the US Fish & Wildlife Service.

Water Resources: The Division of Water Resources has the following comment.

The <u>local floodplain administrator</u> should be contacted concerning the possible need for any floodplain permits or approvals for this project.

ODNR appreciates the opportunity to provide these comments. Please contact Mike Pettegrew at <u>mike.pettegrew@dnr.ohio.gov</u> if you have questions about these comments or need additional information.

Mike Pettegrew Environmental Services Administrator

United States Department of the Interior



FISH AND WILDLIFE SERVICE

Ecological Services 4625 Morse Road, Suite 104 Columbus, Ohio 43230 (614) 416-8993 / FAX (614) 416-8994



September 28, 2023

Project Code: 2023-0125348

Dear Aaron Kwolek:

The U.S. Fish and Wildlife Service (Service) received your recent correspondence requesting information about the subject proposal. We offer the following comments and recommendations to assist you in minimizing and avoiding adverse effects to threatened and endangered species pursuant to the Endangered Species Act of 1973 (16 U.S.C. 1531 et seq), as amended (ESA).

<u>Federally Threatened and Endangered Species</u>: Due to the project, type, size, and location, we do not anticipate adverse effects to federally endangered, threatened, or proposed species or proposed or designated critical habitat. If there are any project modifications during the term of this action, or additional information for listed or proposed species or their critical habitat becomes available, or if new information reveals effects of the action that were not previously considered, then please contact us for additional project review.

If you have questions, or if we can be of further assistance in this matter, please contact our office at (614) 416-8993 or <u>ohio@fws.gov</u>.

Sincerely,

Scott Hicks

Scott Hicks Acting Field Office Supervisor

Representative Photographs November 29, 2023

Appendix C REPRESENTATIVE PHOTOGRAPHS

C.1 WETLAND AND WATERBODY PHOTOGRAPHS





Photo Location 1. View of Wetland 1 at wetland determination sample point location SP01. Photograph taken facing north.



Photo Location 1. View of Wetland 1 at wetland determination sample point location SP01. Photograph taken facing east.





Photo Location 1. View of Wetland 1 at wetland determination sample point location SP01. Photograph taken facing south.



Photo Location 1. View of Wetland 1 at wetland determination sample point location SP01. Photograph taken facing west.





Photo Location 1. View of soil profile at wetland determination sample point location SP01.



Photo Location 2. View of upland (maintained lawn habitat) at wetland determination sample point location SP02. Photograph taken facing south.





Photo Location 2. View of upland (maintained lawn habitat) at wetland determination sample point location SP02. Photograph taken facing north.



Photo Location 3. View of Wetland 2 at wetland determination sample point location SP03. Photograph taken facing north.





Photo Location 3. View of Wetland 2 at wetland determination sample point location SP03. Photograph taken facing east.



Photo Location 3. View of Wetland 2 at wetland determination sample point location SP03. Photograph taken facing south.





Photo Location 3. View of Wetland 2 at wetland determination sample point location SP03. Photograph taken facing west.



Photo Location 3. View of soil profile at wetland determination sample point location SP03.





Photo Location 4. View of upland (new field habitat) at wetland determination sample point location SP04. Photograph taken facing north.



Photo Location 4. View of upland (industrial land) at wetland determination sample point location SP04. Photograph taken facing south.





Photo Location 5. View of upland (new field habitat) at wetland determination sample point location SP05. Photograph taken facing west.



Photo Location 5. View of upland (new field habitat) at wetland determination sample point location SP05. Photograph taken facing east.





Photo Location 6. View of culvert and manmade upland drainage feature within the Project area. Photograph taken facing southwest.



Photo Location 6. View of manmade upland drainage feature within the Project area. Photograph taken facing northeast.





Photo Location 7. View of manmade upland drainage feature within the Project area. Photograph taken facing west.







Photo Location 8. View of Open Water 2. Photograph taken facing north.



Photo Location 8. View of Open Water 2. Photograph taken facing northwest.





Photo Location 9. View of Open Water 1. Photograph taken facing east.



Photo Location 9. View of Open Water 1. Photograph taken facing northeast.





Photo Location 10. View of Open Water 3. Photograph taken facing northwest.



Photo Location 10. View of Open Water 3. Photograph taken facing southwest.





Photo Location 11. View of Open Water 4. Photograph taken facing east.



Photo Location 11. View of Open Water 4. Photograph taken facing southeast.





Photo Location 12. View of Open Water 5. Photograph taken facing north.



Photo Location 12. View of Open Water 5. Photograph taken facing west.





Photo Location 13. View of existing culvert within the project area. Photograph taken facing south.



Photo Location 14. View of manmade upland drainage feature found within the Project area. Photograph taken facing west.

Representative Photographs November 29, 2023

C.2 HABITAT PHOTOGRAPHS



AEP Ohio Transmission Company, Inc. Sifford-Ruble Phase 2 Project Fairfield County, Ohio



Photo Location 1. Representative view of maintained lawn habitat, existing gravel area, and active construction area within the Project area. Photograph taken facing east.



Photo Location 1. Representative view of maintained lawn habitat, existing gravel area, and active construction area within the Project area. Photograph taken facing west.





Photo Location 2. Representative view of industrial land within the Project area. Photograph taken facing southeast.



Photo Location 2. Representative view of industrial land within the Project area. Photograph taken facing south.



AEP Ohio Transmission Company, Inc. Sifford-Ruble Phase 2 Project Fairfield County, Ohio



Photo Location 3. Representative view of new field habitat within the Project area. Photograph taken facing east.



Photo Location 4. Representative view of new field habitat within the Project area. Photograph taken facing west.





Photo Location 5. Representative view of maintained lawn habitat and existing gravel area within the Project area. Photograph taken facing north.



Photo Location 5. Representative view of maintained lawn within the Project area. Photograph taken facing southeast.





Photo Location 6. Representative view of active construction area within the Project area. Photograph taken facing southwest.



Photo Location 6. Representative view of active construction area within the Project area. Photograph taken facing southeast.

Data Forms November 29, 2023

Appendix D DATA FORMS

D.1 WETLAND DETERMINATION DATA FORMS

WETLAND DETERMINATION DATA FORM – Midwest Region

Project/Site: Sifford-Ruble Phase 2 Project	City/County:	Fairfield County	Sampling Date: 10/03/2023
Applicant/Owner: <u>AEP</u>		State:	OH Sampling SP01
Investigator(s): Chastain/Casey	Sec	tion, Township, Range:	
Landform (hillside, terrace, etc.): Depression	Local relief (concave	, convex, none): Co	ncave Slope %: 0
Subregion (LRR or MLRA): LRR M, MLRA	Lat: <u>39.727104</u>	Long: <u>-82.687084</u>	Datum: WGS84
Soil Map Unit Name: <u>Marengo clay loam</u>		NWI classific	ation:
Are climatic / hydrologic conditions on the site typical	for this time of year? Ye	es X No	(If no, explain in Remarks.)
Are Vegetation, Soil, or Hydrology	significantly disturbed? Ar	e "Normal Circumstance	es" present? Yes X No
Are Vegetation, Soil, or Hydrology	naturally problematic? (If	needed, explain any ans	swers in Remarks.)
SUMMARY OF FINDINGS – Attach site map	showing sampling point locations	, transects, important f	eatures, etc.
Hydrophytic Vegetation Present? Yes	X No Is the Sar	npled Area	
,	X No within a V	•	s X No
Wetland Hydrology Present? Yes _	<u>X</u> No		
Remarks: (Explain alternative procedures here or in	a separate report.)		

VEGETATION – Use scientific names of plants.

20 #	Absolute	Dominant	Indicator		
<u>Tree Stratum</u> (Plot size: <u>30 ft</u>)	<u>% Cover</u>	<u>Species</u>	<u>Status</u>	Dominance Test worksheet:	
1		·		Number of Dominant Species	
2	· <u> </u>	<u> </u>		That Are OBL, FACW, or FAC:	2 (A)
3				Total Number of Dominant	
4				Species Across All Strata:	2 (B)
5		·		-	i
Sapling/Shrub Stratum (Plot size: 15 ft)	0	_ = Total Cover		Percent of Dominant Species That Are OBL, FACW, or FAC:	100 <u>(</u> A/B)
1				Prevalence Index worksheet:	
2.				Total % Cover of:	/ultiply by:
3.				OBL species 30 x 1 =	30
4				FACW species 50 x 2 =	100
5				FAC species 10 x 3 =	30
5 4	0	= Total Cover		FACU species 10 x 4 =	40
<u>Herb Stratum</u> (Plot size: <u>5 ft</u>)				UPL species 0 x 5 =	
1. Echinochloa crusgalli	50	Yes	FACW	Column Totals: 100 (A)	 200 (B)
2. Typha angustifolia	30	Yes	OBL	(*)	(B)
3. <u>Setaria pumila</u>	10	No	FAC	Prevalence Index = B/A =	
4. <u>Trifolium pratense</u>	5	No	FACU	Hydrophytic Vegetation Indicators	:
5. <u>Setaria faberi</u>	5	No	FACU	X 1 - Rapid Test for Hydrophytic	/egetation
6				X 2 - Dominance Test is >50%	
7				<u>X</u> 3 - Prevalence Index is $\leq 3.0^1$	
8				4 - Morphological Adaptations ¹	
9				(Provide supporting data in Remarks or on	a separate sheet)
10				Problematic Hydrophytic Veget	ation ¹ (Explain)
<u>Woody Vine Stratum</u> (Plot size: <u>30 ft</u>)	100	= Total Cover		¹ Indicators of hydric soil and wetland hydrology m disturbed or problematic.	ust be present, unless
1				Hydrophytic	
2				Vegetation	
	0	= Total Cover		Present? Yes X N	lo
Remarks: (Include photo numbers here or on a sepa	arate sheet.)				

SOIL

Depth	Matrix	•		x Featur			onfirm the absence of in	
(inches)	Color (moist)	%	Color (moist)	%	Type ¹	Loc ²	Texture	Remarks
0-8	10YR 4/2	100						
		·					Clay Loam	
8-16	10YR 2/1	90	10YR 3/6	10	С	М	Clay Loam	
		·						
		·						
		·						
	oncentration, D=De	pletion, R	M=Reduced Matrix,	MS=Mas	ked San	d Grains		re Lining, M=Matrix.
Hydric Soil I	ndicators:						Indicators for	Problematic Hydric Soils ³ :
Histosol (A	41)		Sandy Gleyed N	latrix (S4)			Coast Prairi	e Redox (A16)
Histic Epip	pedon (A2)		Sandy Redox (S	5)			Iron-Manga	nese Masses (F12)
Black Hist			Stripped Matrix	. ,				Material (F21)
	Sulfide (A4)		Dark Surface (S					w Dark Surface (F22)
	Layers (A5)		Loamy Mucky M				Other (Expl	ain in Remarks)
2 cm Muc	. ,		Loamy Gleyed N	. ,				
·	Below Dark Surface (A	11)	Depleted Matrix					
	k Surface (A12)		X Redox Dark Sur		7)			
	icky Mineral (S1) ky Peat or Peat (S3)		Depleted Dark S		()			
	ayer (if observed):	1	Redox Depressi	UIIS (FO)				
Restrictive I								
	ayer (il observeu).							
Туре:							Undria Sail Draaanti	2 Yes X No
Type: Depth (ir							Hydric Soil Present	? Yes <u>X</u> No
Туре:							Hydric Soil Present	? Yes X No
Type: Depth (ir							Hydric Soil Present	? Yes <u>X</u> No
Type: Depth (ir Remarks:	nches):						Hydric Soil Present	? Yes X No
Type: Depth (in Remarks: IYDROLO	nches):						Hydric Soil Present	? Yes <u>X</u> No
Type: Depth (in Remarks: YDROLO Wetland Hyd	GY drology Indicators:						Secondary Indica	Yes X No
Type: Depth (in Remarks: YDROLO Wetland Hyd Primary Indic	GY drology Indicators:						•	tors (minimum of two required)
Type: Depth (in Remarks: YDROLO Vetland Hyd Primary Indic Surface W	GY drology Indicators: cators (minimum of c ater (A1)		Water-Stained	l Leaves (E	39)		Secondary Indica <u>X</u> Surface Soil Drainage Pa	tors (minimum of two required) Cracks (B6) tterns (B10)
Type: Depth (in Remarks: YDROLO Wetland Hyd Primary Indio Surface W High Wate	GY drology Indicators: cators (minimum of c ater (A1) r Table (A2)		Water-Stained	l Leaves (E a (B13)			Secondary Indica X Surface Soil Drainage Pa Dry-Season	tors (minimum of two required) Cracks (B6) tterns (B10) Water Table (C2)
Type: Depth (in Remarks: WDROLO Wetland Hyp Primary Indic Surface W High Wate Saturation	GY drology Indicators: cators (minimum of c ater (A1) r Table (A2) (A3)		Water-Stained Aquatic Fauna True Aquatic F	l Leaves (E a (B13) Plants (B14	+)		Secondary Indica X Surface Soil Drainage Pa Dry-Season Crayfish Bur	tors (minimum of two required) Cracks (B6) tterns (B10) Water Table (C2) rows (C8)
Type: Depth (in Remarks: YDROLO Wetland Hyd Primary Indic Surface W High Wate Saturation Water Mar	GY drology Indicators: cators (minimum of c ater (A1) r Table (A2) (A3) ks (B1)		Water-Stained Aquatic Fauna True Aquatic F Hydrogen Sulf	l Leaves (E a (B13) Plants (B14 fide Odor (f	+) C1)		Secondary Indica X Surface Soil Drainage Pa Dry-Season Crayfish Buri Saturation Vi	tors (minimum of two required) Cracks (B6) tterns (B10) Water Table (C2) rows (C8) isible on Aerial Imagery (C9)
Type: Depth (in Remarks: YDROLO Wetland Hyd Primary Indic Surface W High Wate Saturation Water Mar Sediment I	GY drology Indicators: cators (minimum of c ater (A1) r Table (A2) (A3) ks (B1) Deposits (B2)		Water-Stained Aquatic Fauna True Aquatic F Hydrogen Sulf XOxidized Rhiz	I Leaves (E a (B13) Plants (B14 fide Odor (f ospheres c) C1) on Living Ro	pots (C3)	Secondary Indica X Drainage Pa Dry-Season Crayfish Bur Saturation Vi	tors (minimum of two required) Cracks (B6) tterns (B10) Water Table (C2) rows (C8) isible on Aerial Imagery (C9) tressed Plants (D1)
Type: Depth (in Remarks: WDROLO Wetland Hyd Primary Indic Surface W High Wate Saturation Water Mar Sediment I Drift Depos	GY drology Indicators: cators (minimum of c ater (A1) r Table (A2) (A3) ks (B1) Deposits (B2) sits (B3)		Water-Stained Aquatic Fauna True Aquatic F Hydrogen Sulf X Oxidized Rhiz	I Leaves (E a (B13) Plants (B14 fide Odor (f ospheres c reduced Iro) C1) on Living Ro on (C4)		Secondary Indica X Surface Soil Drainage Pa Dry-Season Crayfish Bur Saturation Vi Stunted or S Geomorphic	tors (minimum of two required) Cracks (B6) tterns (B10) Water Table (C2) rows (C8) isible on Aerial Imagery (C9) tressed Plants (D1) Position (D2)
Type: Depth (in Remarks: YDROLO Wetland Hyu Primary Indic Surface W High Wate Saturation Water Mar Sediment I Drift Depos Algal Mat o	GY drology Indicators: cators (minimum of c ater (A1) r Table (A2) (A3) ks (B1) Deposits (B2) sits (B3) or Crust (B4)		Water-Stained Aquatic Fauna True Aquatic F Hydrogen Sulf X Oxidized Rhiz Presence of R	I Leaves (E a (B13) Plants (B14 fide Odor (f ospheres c reduced Iro eduction in) C1) on Living Ro on (C4)		Secondary Indica X Drainage Pa Dry-Season Crayfish Bur Saturation Vi Stunted or S	tors (minimum of two required) Cracks (B6) tterns (B10) Water Table (C2) rows (C8) isible on Aerial Imagery (C9) tressed Plants (D1) Position (D2)
Type: Depth (in Remarks: YDROLO Wetland Hyp Primary Indic Surface W High Wate Saturation Water Mar Sediment I Drift Depos Algal Mat o Iron Depos	GY drology Indicators: cators (minimum of c ater (A1) r Table (A2) (A3) ks (B1) Deposits (B2) sits (B3) or Crust (B4)	one is req	Water-Stained Aquatic Fauna True Aquatic F Hydrogen Sulf X Oxidized Rhize Presence of R Recent Iron Re	I Leaves (E a (B13) Plants (B14 fide Odor (f ospheres c reduced Iro eduction in rface (C7)	.) C1) on Living Ro n (C4) Tilled Soil:		Secondary Indica X Surface Soil Drainage Pa Dry-Season Crayfish Bur Saturation Vi Stunted or S Geomorphic	tors (minimum of two required) Cracks (B6) tterns (B10) Water Table (C2) rows (C8) isible on Aerial Imagery (C9) tressed Plants (D1) Position (D2)
Type: Depth (in Remarks: YDROLO Vetland Hype Primary Indic Surface W High Wate Saturation Water Mar Sediment I Drift Depos Algal Mat o Iron Depos Inundation	GY drology Indicators: cators (minimum of c ater (A1) r Table (A2) (A3) ks (B1) Deposits (B2) sits (B3) or Crust (B4) sits (B5)	one is requ	Water-Stained Aquatic Fauna True Aquatic F Hydrogen Sulf XOxidized Rhiz Presence of R Recent Iron R Gauge or Well	I Leaves (E a (B13) Plants (B14 fide Odor (f ospheres c educed Iro eduction in rface (C7) I Data (D9)	.) C1) on Living Ro n (C4) Tilled Soil:		Secondary Indica X Surface Soil Drainage Pa Dry-Season Crayfish Bur Saturation Vi Stunted or S Geomorphic	tors (minimum of two required) Cracks (B6) tterns (B10) Water Table (C2) rows (C8) isible on Aerial Imagery (C9) tressed Plants (D1) Position (D2)
Type: Depth (in Remarks: YDROLO Vetland Hyd Primary India Surface W High Wate Saturation Water Mar Sediment I Orift Depos Algal Mat o Iron Depos Inundation Sparsely V	GY drology Indicators: cators (minimum of c ater (A1) r Table (A2) (A3) ks (B1) Deposits (B2) sits (B3) or Crust (B4) sits (B5) Visible on Aerial Imager /egetated Concave Surfa	one is requ	Water-Stained Aquatic Fauna True Aquatic F Hydrogen Sulf X Oxidized Rhize Presence of R Recent Iron Re	I Leaves (E a (B13) Plants (B14 fide Odor (f ospheres c educed Iro eduction in rface (C7) I Data (D9)	.) C1) on Living Ro n (C4) Tilled Soil:		Secondary Indica X Surface Soil Drainage Pa Dry-Season Crayfish Bur Saturation Vi Stunted or S Geomorphic	tors (minimum of two required) Cracks (B6) tterns (B10) Water Table (C2) rows (C8) isible on Aerial Imagery (C9) tressed Plants (D1) Position (D2)
Type: Depth (in Remarks: Wetland Hype Primary Indic Surface W High Wate Saturation Water Mar Sediment I Drift Depos Algal Mat o Iron Depos Inundation	GY drology Indicators: cators (minimum of c ater (A1) r Table (A2) (A3) ks (B1) Deposits (B2) sits (B3) or Crust (B4) sits (B5) Visible on Aerial Imager /egetated Concave Surfa vations:	one is requ y (B7) ce (B8)	Water-Stained Aquatic Fauna True Aquatic Fauna Hydrogen Sulf X Oxidized Rhize Presence of R Recent Iron Re Gauge or Well Other (Explain No X De	I Leaves (E a (B13) Plants (B14 fide Odor (f ospheres c educed Iro eduction in rface (C7) I Data (D9)	i) C1) on Living Ro n (C4) Tilled Soil: ks)		Secondary Indica X Surface Soil Drainage Pa Dry-Season Crayfish Bur Saturation Vi Stunted or S Geomorphic	tors (minimum of two required) Cracks (B6) tterns (B10) Water Table (C2) rows (C8) isible on Aerial Imagery (C9) tressed Plants (D1) Position (D2)
Type: Depth (in Remarks: Primary Indio Surface W High Wate Saturation Water Mar Sediment I Drift Depos Algal Mat o Iron Depos Inundation Sparsely V	GY drology Indicators: cators (minimum of c ater (A1) r Table (A2) (A3) ks (B1) Deposits (B2) sits (B3) or Crust (B4) sits (B5) Visible on Aerial Imager /egetated Concave Surfa vations: er Present Ye	one is requ y (B7) ce (B8)	Water-Stained Aquatic Fauna True Aquatic F Hydrogen Sulf X Oxidized Rhiz Presence of R Recent Iron Re Cauge or Well Other (Explain No X De No X De	I Leaves (E a (B13) Plants (B14 fide Odor (oospheres c educed Irc eduction in rface (C7) I Data (D9) i in Remark	i) C1) on Living Ro n (C4) Tilled Soil: (s) nes):		Secondary Indica X Surface Soil Drainage Pa Dry-Season Crayfish Bur Saturation Vi Stunted or S Geomorphic	tors (minimum of two required) Cracks (B6) tterns (B10) Water Table (C2) rows (C8) isible on Aerial Imagery (C9) tressed Plants (D1) Position (D2)
Type: Depth (in Remarks: WPTROLO Wetland Hyp Primary Indic Surface W High Wate Saturation Water Mar Sediment I Drift Depos Algal Mat o Iron Depos Inundation Sparsely V Field Obser Surface Wate Water Table Saturation Po	GY drology Indicators: cators (minimum of c ater (A1) r Table (A2) (A3) ks (B1) Deposits (B2) sits (B3) or Crust (B4) sits (B5) Visible on Aerial Imager Vegetated Concave Surfa vations: er Present Ye Present Ye	one is requ y (B7) ce (B8) es	Water-Stained Aquatic Fauna True Aquatic Fauna Hydrogen Sulf X Oxidized Rhize Presence of R Recent Iron Re Gauge or Well Other (Explain No X De No X De	I Leaves (E a (B13) Plants (B14 ide Odor (cospheres c educed Irc eduction in rface (C7) I Data (D9) i in Remark) C1) n Living Ro n (C4) Tilled Soil: (s) (s) nes):		Secondary Indica X Surface Soil Drainage Pa Dry-Season Crayfish Bur Saturation Vi Stunted or S Geomorphic	tors (minimum of two required) Cracks (B6) tterns (B10) Water Table (C2) rows (C8) isible on Aerial Imagery (C9) tressed Plants (D1) Position (D2) Test (D5)
Type: Depth (in Remarks: Primary Indic Surface W High Wate Saturation Water Mar Sediment I Drift Depos Algal Mat o Iron Depos Inundation Sparsely V Field Obser Surface Wate Water Table Saturation Ph (includes cap	GY drology Indicators: cators (minimum of c ater (A1) r Table (A2) (A3) ks (B1) Deposits (B2) sits (B3) or Crust (B4) sits (B5) Visible on Aerial Imager Vegetated Concave Surfa vations: er Present Ye Present Ye	y (B7) ce (B8) cs	Water-Stained Aquatic Fauna True Aquatic F Hydrogen Sulf X Oxidized Rhize Presence of R Recent Iron R Gauge or Well Other (Explain No X De No X De No X De	I Leaves (E a (B13) Plants (B14 fide Odor (I ospheres c educed Irc eduction in rface (C7) I Data (D9) h in Remark opth (inck epth (inck epth (inck	2) C1) on Living Ro n (C4) Tilled Soil: ((K) (K) (C4) (C4) (C4) (C4) (C4) (C4) (C4) (C4	s (C6)	Secondary Indica X Surface Soil Drainage Pa Dry-Season Crayfish Bur Saturation Vi Stunted or S Geomorphic X FAC-Neutral	tors (minimum of two required) Cracks (B6) tterns (B10) Water Table (C2) rows (C8) isible on Aerial Imagery (C9) tressed Plants (D1) Position (D2) Test (D5)

WETLAND DETERMINATION DATA FORM – Midwest Region

Project/Site: Sifford-Ruble Phase 2 Project	City/County: Fairfield County Sampling Date: 10/03/2023
Applicant/Owner: AEP	State: OH Sampling State: OH Sompling SP02
Investigator(s): Chastain/Casey	Section, Township, Range: S5, T014N, R019W
Landform (hillside, terrace, etc.): Footslope	Local relief (concave, convex, none): Convex Slope %: 10
Subregion (LRR or MLRA): LRR M, MLRA Lat: 39.72	178 Long: -82.687198 Datum: WGS84
Soil Map Unit Name: Marengo clay loam	NWI classification:
Are climatic / hydrologic conditions on the site typical for this tim	e of year? Yes X No (If no, explain in Remarks.)
Are Vegetation, Soil, or Hydrology signi	icantly disturbed? Are "Normal Circumstances" present? Yes X No
Are Vegetation, Soil, or Hydrology nature	ally problematic? (If needed, explain any answers in Remarks.)
SUMMARY OF FINDINGS – Attach site map showing s	ampling point locations, transects, important features, etc.
Hydrophytic Vegetation Present? Yes No	X Is the Sampled Area
Hydric Soil Present? Yes <u>No</u>	X within a Wetland? Yes No X
Wetland Hydrology Present? Yes No	<u>x</u>
Remarks: (Explain alternative procedures here or in a separate	report.)

VEGETATION – Use scientific names of plants.

	Absolute	Dominant	Indicator		
<u>Tree Stratum</u> (Plot size: <u>30 ft</u>)	<u>% Cover</u>	<u>Species</u>	<u>Status</u>	Dominance Test worksheet:	
1				Number of Dominant Species	
2				That Are OBL, FACW, or FAC:	1 (A)
3				Total Number of Dominant	
4				Species Across All Strata:	2 (B)
5					(-)
	0	_ = Total Cover		Percent of Dominant Species	50 (1/5)
<u>Sapling/Shrub Stratum</u> (Plot size: <u>15 ft</u>)				That Are OBL, FACW, or FAC:	50 (A/B)
1				Prevalence Index worksheet:	
2				Total % Cover of:	Multiply by:
3				OBL species 5 x 1 =	5
4				FACW species 0 x 2 =	= 0
5					75
	0	= Total Cover		FACU species 65 x 4 =	
<u>Herb Stratum</u> (Plot size: <u>5 ft</u>)				· <u> </u>	
1. Setaria faberi	25	Yes	FACU	UPL species 0 x 5 =	
2. Setaria pumila	25	Yes	FAC	Column Totals: 95 (A)	<u> </u>
3. <u>Melilotus officinalis</u>	20	No	FACU	Prevalence Index = B/A =	3.58
4. <u>Conyza canadensis</u>	15	No	FACU	Hydrophytic Vegetation Indicators	5:
5. <u>Typha angustifolia</u>	5	No	OBL	1 - Rapid Test for Hydrophytic	Vegetation
6. <u>Sorghum halepense</u>	5	No	FACU	2 - Dominance Test is >50%	
7				3 - Prevalence Index is ≤3.0 ¹	
8		<u> </u>		4 - Morphological Adaptations ¹	
9				(Provide supporting data in Remarks or on	a separate sheet)
10				Problematic Hydrophytic Vege	tation ¹ (Explain)
<u>Woody Vine Stratum</u> (Plot size: <u>30 ft</u>)	95	= Total Cover		¹ Indicators of hydric soil and wetland hydrology n disturbed or problematic.	nust be present, unless
1				Hydrophytic	
2				Vegetation	
	0	= Total Cover		Present? Yes N	10 <u>X</u>
Remarks: (Include photo numbers here or on a sepa	rate sheet.)				

۶ŀ .) SOIL

Depth	Matrix	Redo	ox Featu	res			
inches) Color (r	noist) %	Color (moist)	%	Type ¹	Loc ²	Texture	Remarks
0-16 10YR 4/		· · · · · · · · · · · · · · · · · · ·					
0-16 10YR 4/	3 100					Clay Loam	
<u></u>	<u> </u>						
¹ Type: C=Concentration	n, D=Depletion, I	RM=Reduced Matrix,	MS=Ma	sked San	d Grains		re Lining, M=Matrix.
lydric Soil Indicators:						Indicators for	r Problematic Hydric Soils ³ :
Histosol (A1)		Sandy Gleyed N	/latrix (S4))		Coast Prair	ie Redox (A16)
Histic Epipedon (A2)		Sandy Redox (S	\$5)			Iron-Manga	anese Masses (F12)
Black Histic (A3)		Stripped Matrix	(S6)			Red Paren	t Material (F21)
Hydrogen Sulfide (A4)		Dark Surface (S	7)			Very Shallo	ow Dark Surface (F22)
Stratified Layers (A5)		Loamy Mucky M	lineral (F1)		Other (Exp	lain in Remarks)
2 cm Muck (A10)		Loamy Gleyed N	Matrix (F2)			
Depleted Below Dark S	urface (A11)	Depleted Matrix	(F3)				
Thick Dark Surface (A1	2)	Redox Dark Sur	face (F6)				
Sandy Mucky Mineral (S1)	Depleted Dark S	Surface (F	7)			
	. (00)	Deday Demasa	(=)				
5 cm Mucky Peat or Pe	at (S3)	Redox Depressi	ons (F8)				
5 cm Mucky Peat or Pe Restrictive Layer (if ob		Redox Depress	ons (F8)				
		Redox Depress	ons (F8)				
Restrictive Layer (if ob			ons (F8)			Hydric Soil Present	? Yes <u>No X</u>
Restrictive Layer (if ob Type: Depth (inches):			ons (F8)			Hydric Soil Present	? Yes <u>No X</u>
Restrictive Layer (if ob Type: Depth (inches):			ons (F8)			Hydric Soil Present	? Yes <u>No X</u>
Restrictive Layer (if ob Type: Depth (inches): Remarks: YDROLOGY	served):		ons (F8)				
Restrictive Layer (if ob Type: Depth (inches): Remarks: YDROLOGY Netland Hydrology Ind	served):					Secondary Indica	ators (minimum of two required)
Restrictive Layer (if observations) Type: Depth (inches): Remarks: YDROLOGY Vetland Hydrology Ind	served):		apply)	89)		Secondary Indica	ators (minimum of two required) Cracks (B6)
Restrictive Layer (if obs Type: Depth (inches): Remarks: YDROLOGY Vetland Hydrology Ind Primary Indicators (minir	served):	quired; check all that	apply)	B9)		<u>Secondary Indica</u> Surface Soil Drainage Pa	ators (minimum of two required) Cracks (B6) atterns (B10)
Restrictive Layer (if obs Type: Depth (inches): Remarks: YDROLOGY Vetland Hydrology Ind Primary Indicators (mining Surface Water (A1)	served):	quired; check all that	apply) J Leaves (I a (B13)			<u>Secondary Indica</u> Surface Soil Drainage Pa Dry-Season	ators (minimum of two required) Cracks (B6) atterns (B10) Water Table (C2)
Restrictive Layer (if obs Type: Depth (inches): Remarks: YDROLOGY Vetland Hydrology Ind Primary Indicators (minin Surface Water (A1) High Water Table (A2)	served):	quired; check all that Water-Stained Aquatic Fauna	<u>applγ)</u> J Leaves (Ι a (Β13) Plants (Β1-	4)		<u>Secondary Indica</u> Surface Soil Drainage Pa Dry-Season Crayfish Bu	ators (minimum of two required) Cracks (B6) atterns (B10) Water Table (C2) rrows (C8)
	served):	<u>quired; check all that</u> Water-Stained Aquatic Fauna True Aquatic I	<u>apply)</u> J Leaves (I a (B13) Plants (B1- fide Odor (4) (C1)	oots (C3)	Secondary Indica Surface Soil Drainage Pa Dry-Season Crayfish Bui Saturation V	ators (minimum of two required) Cracks (B6) atterns (B10) Water Table (C2) rrows (C8) 'isible on Aerial Imagery (C9)
Restrictive Layer (if obs Type: Depth (inches): Remarks: YDROLOGY Vetland Hydrology Ind Primary Indicators (minin Surface Water (A1) High Water Table (A2) Saturation (A3) Water Marks (B1)	served):	quired; check all that Water-Stained Aquatic Fauna True Aquatic I Hydrogen Sul	apply) I Leaves (I a (B13) Plants (B1- fide Odor (ospheres	4) (C1) on Living Re	oots (C3)	Secondary Indica Surface Soil Drainage Pa Dry-Season Crayfish Bur Saturation V Stunted or S	ators (minimum of two required) Cracks (B6) atterns (B10) Water Table (C2) rrows (C8) fisible on Aerial Imagery (C9) Stressed Plants (D1)
Restrictive Layer (if obs Type: Depth (inches): Remarks: YDROLOGY Vetland Hydrology Ind Primary Indicators (minir Surface Water (A1) High Water Table (A2) Saturation (A3) Water Marks (B1) Sediment Deposits (B2)	served):	quired; check all that Water-Stained Aquatic Fauna True Aquatic I Hydrogen Sut Oxidized Rhiz	apply) d Leaves (l a (B13) Plants (B1- fide Odor (ospheres Reduced In	4) C1) on Living Re on (C4)		Secondary Indica Surface Soil Drainage Pa Dry-Season Crayfish Bur Saturation V Stunted or S Geomorphic	ators (minimum of two required) Cracks (B6) atterns (B10) Water Table (C2) rrows (C8) fisible on Aerial Imagery (C9) Stressed Plants (D1) : Position (D2)
Restrictive Layer (if obs Type: Depth (inches): Remarks: YDROLOGY Vetland Hydrology Ind Primary Indicators (minin Surface Water (A1) High Water Table (A2) Saturation (A3) Water Marks (B1) Sediment Deposits (B2) Drift Deposits (B3)	served):	quired; check all that Water-Stained Aquatic Fauna True Aquatic I Hydrogen Sut Oxidized Rhiz Presence of F	apply) d Leaves (I a (B13) Plants (B1- fide Odor (ospheres Reduced In eduction in	4) C1) on Living R on (C4) n Tilled Soil		Secondary Indica Surface Soil Drainage Pa Dry-Season Crayfish Bur Saturation V Stunted or S	ators (minimum of two required) Cracks (B6) atterns (B10) Water Table (C2) rrows (C8) fisible on Aerial Imagery (C9) Stressed Plants (D1) : Position (D2)
Restrictive Layer (if observation of the second	icators: num of one is re	quired; check all that Water-Stained Aquatic Fauna True Aquatic I Hydrogen Sut Oxidized Rhiz Presence of R Recent Iron R	apply) I Leaves (I a (B13) Plants (B1- fide Odor (ospheres Reduced In eduction in rface (C7)	4) (C1) on Living Ru on (C4) n Tilled Soil		Secondary Indica Surface Soil Drainage Pa Dry-Season Crayfish Bur Saturation V Stunted or S Geomorphic	ators (minimum of two required) Cracks (B6) atterns (B10) Water Table (C2) rrows (C8) fisible on Aerial Imagery (C9) Stressed Plants (D1) : Position (D2)
Restrictive Layer (if obs Type: Depth (inches): Remarks: YDROLOGY Vetland Hydrology Ind Primary Indicators (minir Surface Water (A1) High Water Table (A2) Saturation (A3) Water Marks (B1) Sediment Deposits (B2) Drift Deposits (B3) Algal Mat or Crust (B4) Iron Deposits (B5)	icators: num of one is re	quired; check all that Water-Stained Aquatic Fauna True Aquatic I True Aquatic I Hydrogen Sut Oxidized Rhiz Presence of R Recent Iron R Thin Muck Su	apply) I Leaves (I a (B13) Plants (B1 Fide Odor (ospheres Reduced In eduction in rface (C7) I Data (D9	4) (C1) on Living Re on (C4) n Tilled Soil)		Secondary Indica Surface Soil Drainage Pa Dry-Season Crayfish Bur Saturation V Stunted or S Geomorphic	ators (minimum of two required) Cracks (B6) atterns (B10) Water Table (C2) rrows (C8) fisible on Aerial Imagery (C9) Stressed Plants (D1) : Position (D2)
Restrictive Layer (if obs Type: Depth (inches): Remarks: YDROLOGY Netland Hydrology Ind Primary Indicators (minir Surface Water (A1) High Water Table (A2) Saturation (A3) Water Marks (B1) Sediment Deposits (B2) Drift Deposits (B3) Algal Mat or Crust (B4) Iron Deposits (B5) Inundation Visible on Aer Sparsely Vegetated Com	icators: num of one is re	quired; check all that Water-Stained Aquatic Fauna True Aquatic I Hydrogen Sul Oxidized Rhiz Oxidized Rhiz Presence of R Recent Iron R Thin Muck Su Gauge or Wel Other (Explain	apply) I Leaves (I a (B13) Plants (B1- fide Odor (ospheres Reduced Int eduction in rface (C7) I Data (D9 n in Remar	4) (C1) on Living Re on (C4) n Tilled Soil) ks)		Secondary Indica Surface Soil Drainage Pa Dry-Season Crayfish Bur Saturation V Stunted or S Geomorphic	ators (minimum of two required) Cracks (B6) atterns (B10) Water Table (C2) rrows (C8) fisible on Aerial Imagery (C9) Stressed Plants (D1) : Position (D2)
Restrictive Layer (if obs Type:	icators: num of one is re	quired; check all that Water-Stained Aquatic Fauna True Aquatic I Hydrogen Sul Oxidized Rhiz Oxidized Rhiz 	apply) I Leaves (I a (B13) Plants (B1 Fide Odor (ospheres Reduced In eduction in rface (C7) I Data (D9	4) (C1) on Living Re on (C4) n Tilled Soil) ks)		Secondary Indica Surface Soil Drainage Pa Dry-Season Crayfish Bur Saturation V Stunted or S Geomorphic	ators (minimum of two required) Cracks (B6) atterns (B10) Water Table (C2) rrows (C8) fisible on Aerial Imagery (C9) Stressed Plants (D1) : Position (D2)
Restrictive Layer (if obs Type: Depth (inches): Remarks: YDROLOGY Vetland Hydrology Ind Primary Indicators (minir Surface Water (A1) High Water Table (A2) Saturation (A3) Water Marks (B1) Sediment Deposits (B2) Drift Deposits (B3) Algal Mat or Crust (B4) Iron Deposits (B5) Inundation Visible on Aer Sparsely Vegetated Cond Field Observations: Surface Water Present	icators: num of one is re ial Imagery (B7) cave Surface (B8)	quired; check all that	apply) I Leaves (I a (B13) Plants (B1- fide Odor (ospheres Reduced Int eduction in rface (C7) I Data (D9 n in Remar	4) (C1) on Living Ro on (C4) n Tilled Soil) ks) hes):		Secondary Indica Surface Soil Drainage Pa Dry-Season Crayfish Bur Saturation V Stunted or S Geomorphic	ators (minimum of two required) Cracks (B6) atterns (B10) Water Table (C2) rrows (C8) fisible on Aerial Imagery (C9) Stressed Plants (D1) : Position (D2)
Restrictive Layer (if obs Type: Depth (inches): Remarks: YDROLOGY Wetland Hydrology Ind Primary Indicators (minir Surface Water (A1) High Water Table (A2) Saturation (A3) Water Marks (B1) Sediment Deposits (B2) Drift Deposits (B3) Algal Mat or Crust (B4) Iron Deposits (B5) Inundation Visible on Aer	icators: num of one is re num of one is re ves Yes Yes	quired; check all that	apply) d Leaves (l a (B13) Plants (B1- fide Odor (ospheres Reduced Irr eduction ir rface (C7) I Data (D9 n in Remar epth (inc	4) (C1) on Living Ro on (C4) n Tilled Soil) ks) hes): hes):		Secondary Indica Surface Soil Drainage Pa Dry-Season Crayfish Bur Saturation V Stunted or S Geomorphic	ators (minimum of two required) Cracks (B6) atterns (B10) Water Table (C2) rrows (C8) 'isible on Aerial Imagery (C9) Stressed Plants (D1) : Position (D2) I Test (D5)
Restrictive Layer (if obs Type:	icators: num of one is re ial Imagery (B7) cave Surface (B8) Yes Yes Yes	quired; check all that	apply) d Leaves (I a (B13) Plants (B1- fide Odor (ospheres educed In eduction in rface (C7) I Data (D9 n in Reman epth (inc epth (inc epth (inc	4) C1) on Living Ru on (C4) n Tilled Soil) ks) hes): hes):	s (C6)	Secondary Indica Surface Soil Drainage Pa Dry-Season Crayfish Bui Saturation V Stunted or S Geomorphic FAC-Neutra	ators (minimum of two required) Cracks (B6) atterns (B10) Water Table (C2) rrows (C8) 'isible on Aerial Imagery (C9) Stressed Plants (D1) : Position (D2) I Test (D5)

WETLAND DETERMINATION DATA FORM – Midwest Region

Project/Site: Sifford-Ruble Phase 2 Project	City/County	Fairfield County	Sampling Date: 10/03/2023
Applicant/Owner: <u>AEP</u>		State:	OH Sampling Point: SP03
Investigator(s): Chastain/Casey	Sec	tion, Township, Range:	
Landform (hillside, terrace, etc.): Depression	Local relief (concave	, convex, none): Co	oncave Slope %: 5
Subregion (LRR or MLRA): LRR M, MLRA	Lat: <u>39.72687</u>	Long: <u>-82.687659</u>	Datum: WGS84
Soil Map Unit Name: <u>Marengo clay loam</u>		NWI classific	cation: PUBGx
Are climatic / hydrologic conditions on the site typ	cal for this time of year? Ye	es X No	(If no, explain in Remarks.)
Are Vegetation, Soil, or Hydrolog	/ significantly disturbed? Ar	e "Normal Circumstance	es" present? Yes X No
Are Vegetation, Soil, or Hydrolog	naturally problematic? (If	needed, explain any ans	swers in Remarks.)
SUMMARY OF FINDINGS – Attach site n	ap showing sampling point locations	, transects, important	features, etc.
Hydrophytic Vegetation Present? Ye	<u>X</u> No Is the Sat	npled Area	
	X No within a V	•	s X No
Wetland Hydrology Present? Ye	s <u>X</u> No		
Remarks: (Explain alternative procedures here c	in a separate report.)		

VEGETATION – Use scientific names of plants.

	Absolute	Dominant	Indicator		
<u>Tree Stratum</u> (Plot size: <u>30 ft</u>)	<u>% Cover</u>	Species	<u>Status</u>	Dominance Test worksheet:	
1				Number of Dominant Species	
2				That Are OBL, FACW, or FAC:	2 (A)
3				Total Number of Dominant	
4		<u> </u>		Species Across All Strata:	2 (B)
5		·			i i i
Sapling/Shrub Stratum (Plot size:15 ft)	0	_ = Total Cover		Percent of Dominant Species That Are OBL, FACW, or FAC:	100 <u>(</u> A/B)
1. Salix nigra	15	Yes	OBL	Prevalence Index worksheet:	
2. Pyrus calleryana	5	No	UPL	Total % Cover of:	Multiply by:
3				OBL species 70 x 1 =	70
4				FACW species 15 x 2 =	30
5				FAC species 10 x 3 =	30
F #	20	= Total Cover		FACU species 10 x 4 =	40
<u>Herb Stratum</u> (Plot size: <u>5 ft</u>)				UPL species 5 x 5 =	25
1. Typha angustifolia	40	Yes	OBL	Column Totals: 110 (A)	195 (B)
2. Leersia oryzoides	15	No	OBL		<u> </u>
3. <u>Symphyotrichum novae-angliae</u>	15	No	FACW	Prevalence Index = B/A =	
4. <u>Toxicodendron radicans</u>	10	No	FAC	Hydrophytic Vegetation Indicators	:
5. <u>Solidago canadensis</u>	5	No	FACU	X 1 - Rapid Test for Hydrophytic	Vegetation
6. <u>Symphyotrichum pilosum</u>	5	No	FACU	X 2 - Dominance Test is >50%	
7	. <u> </u>			<u>X</u> 3 - Prevalence Index is $\leq 3.0^1$	
8				4 - Morphological Adaptations ¹	
9				(Provide supporting data in Remarks or on	a separate sheet)
10				Problematic Hydrophytic Veget	ation ¹ (Explain)
<u>Woody Vine Stratum</u> (Plot size: <u>30 ft</u>)	90	= Total Cover		¹ Indicators of hydric soil and wetland hydrology m disturbed or problematic.	ust be present, unless
1				Hydrophytic	
2				Vegetation	
	0	= Total Cover		Present? Yes X N	lo
Remarks: (Include photo numbers here or on a sep	arate sheet.)				

US Army Corps of Engineers

SOIL

Depth	Matrix		p th needed to docu Redo	x Featur				
inches)	Color (moist)	%	Color (moist)	%	Type ¹	Loc ²	Texture	Remarks
€Ĩ	10YR 4/2	100					Loamy Sand	Sediment deposits on riprap
Î -8	10YR 4/2	95	10YR 3/6	5	С	м	Loamy Sand	
								_
¹ Type: C=C	Concentration, D=Dep	oletion, R	M=Reduced Matrix,	MS=Mas	ked San	d Grains	. ² Location: P	L=Pore Lining, M=Matrix.
ydric Soil	Indicators:						Indicator	rs for Problematic Hydric Soils ³ :
Black Hist Hydrogen Stratified 2 cm Muc Depleted Thick Dar Sandy Mu 5 cm Muc Restrictive I	pedon (A2) tic (A3) I Sulfide (A4) Layers (A5) kk (A10) Below Dark Surface (A k Surface (A12) ucky Mineral (S1) ky Peat or Peat (S3) Layer (if observed):		Sandy Gleyed M Sandy Redox (S Stripped Matrix Dark Surface (S Loamy Mucky M Loamy Gleyed M Depleted Matrix X Redox Dark Sur Depleted Dark S Redox Depressi	85) (S6) 7) Iineral (F1 Matrix (F2) (F3) (F3) face (F6) Surface (F)		Iron-N Red F Very	t Prairie Redox (A16) Manganese Masses (F12) Parent Material (F21) Shallow Dark Surface (F22) • (Explain in Remarks)
Vetland Hy	drology Indicators:	one is rea	uired: check all that	apply)				Indicators (minimum of two required)
Vetland Hy Primary Indic	drology Indicators: cators (minimum of o	one is req			20)		Surfac	ce Soil Cracks (B6)
Vetland Hy rimary India Surface W	drology Indicators: cators (minimum of o /ater (A1)	one is req	Water-Stained	l Leaves (E	39)		Surfac	ce Soil Cracks (B6) age Patterns (B10)
/etland Hy rimary India Surface W	drology Indicators: cators (minimum of o l'ater (A1) er Table (A2)	ne is req	Water-Stained	d Leaves (E a (B13)			Surfac	ce Soil Cracks (B6) age Patterns (B10) eason Water Table (C2)
/etland Hy rimary India Surface W	drology Indicators: cators (minimum of o /ater (A1) er Table (A2) (A3)	one is req	Water-Stained	d Leaves (E a (B13) Plants (B14)		Surface Draina Dry-Si Crayfi	ce Soil Cracks (B6) age Patterns (B10) eason Water Table (C2) sh Burrows (C8)
Vetland Hy rimary India Surface W High Wate Saturation Water Mar	drology Indicators: cators (minimum of o /ater (A1) er Table (A2) (A3)	ne is req	Water-Stained Aquatic Fauna True Aquatic I X Hydrogen Sul	l Leaves (E a (B13) Plants (B14 fide Odor (() C1)	pots (C3)	Surfac Draina Dry-Su Crayfi Satura	ce Soil Cracks (B6) age Patterns (B10) eason Water Table (C2) sh Burrows (C8) ation Visible on Aerial Imagery (C9)
Vetland Hy rimary India Surface W High Wate Saturation Water Mar	drology Indicators: cators (minimum of o /ater (A1) er Table (A2) (A3) rks (B1) Deposits (B2)	one is req	Water-Stained Aquatic Fauna True Aquatic I	d Leaves (E a (B13) Plants (B14 fide Odor (f ospheres c) C1) on Living Ro	oots (C3)	Surface Draina Dry-Su Crayfi Satura	ce Soil Cracks (B6) age Patterns (B10) eason Water Table (C2) sh Burrows (C8) ation Visible on Aerial Imagery (C9) ed or Stressed Plants (D1)
Vetland Hy rimary India Surface W High Wate Saturation Water Mar Sediment Drift Depo	drology Indicators: cators (minimum of o /ater (A1) er Table (A2) (A3) rks (B1) Deposits (B2)	one is req	Water-Stained Aquatic Fauna True Aquatic I X Hydrogen Sul	d Leaves (E a (B13) Plants (B14 fide Odor (ospheres c Reduced Iro	e) C1) on Living Ro on (C4)		Surface Draina Dry-So Crayfi Satura Sturte Geom	ce Soil Cracks (B6) age Patterns (B10) eason Water Table (C2) sh Burrows (C8) ation Visible on Aerial Imagery (C9)
Vetland Hy rimary India Surface W High Wate Saturation Water Mar Sediment Drift Depo	drology Indicators: cators (minimum of o /ater (A1) er Table (A2) (A3) rks (B1) Deposits (B2) sits (B3) or Crust (B4)	one is req	Water-Stained Aquatic Fauna True Aquatic I X Hydrogen Sul Oxidized Rhiz	d Leaves (E a (B13) Plants (B14 fide Odor (f ospheres c Reduced Iro eduction in	e) C1) on Living Ro on (C4)		Surface Draina Dry-So Crayfi Satura Sturte Geom	ce Soil Cracks (B6) age Patterns (B10) eason Water Table (C2) sh Burrows (C8) ation Visible on Aerial Imagery (C9) ed or Stressed Plants (D1) orphic Position (D2)
Vetland Hy rimary India Surface W High Wate Saturation Water Mar Sediment Drift Depo Algal Mat of Iron Depos	drology Indicators: cators (minimum of o /ater (A1) er Table (A2) (A3) rks (B1) Deposits (B2) sits (B3) or Crust (B4)		Water-Stained Aquatic Fauna True Aquatic I X Hydrogen Sut Oxidized Rhiz Presence of R Recent Iron R	d Leaves (E a (B13) Plants (B14 fide Odor (f ospheres o Reduced Iro eduction in rface (C7)	.) C1) on Living Ro n (C4) Tilled Soils		Surface Draina Dry-So Crayfi Satura Sturte Geom	ce Soil Cracks (B6) age Patterns (B10) eason Water Table (C2) sh Burrows (C8) ation Visible on Aerial Imagery (C9) ed or Stressed Plants (D1) orphic Position (D2)
Vetland Hy rimary India Surface W High Wate Saturation Water Mar Sediment Drift Depo Algal Mat o Iron Depos	drology Indicators: cators (minimum of o /ater (A1) er Table (A2) (A3) rks (B1) Deposits (B2) sits (B3) or Crust (B4) sits (B5)	y (B7)	Water-Stained Aquatic Fauna True Aquatic I X Hydrogen Sul Oxidized Rhiz Presence of R Recent Iron R Gauge or Wel	d Leaves (E a (B13) Plants (B14 fide Odor (ospheres c Reduced Iro eduction in rface (C7) I Data (D9)	i) C1) on Living Ro n (C4) Tilled Soils		Surface Draina Dry-So Crayfi Satura Sturte Geom	ce Soil Cracks (B6) age Patterns (B10) eason Water Table (C2) sh Burrows (C8) ation Visible on Aerial Imagery (C9) ed or Stressed Plants (D1) orphic Position (D2)
/etland Hy, rimary India Surface W High Wate Saturation Water Mar Sediment Drift Deposition Algal Mat of Iron Deposition Inundation Sparsely V	drology Indicators: cators (minimum of o /ater (A1) er Table (A2) (A3) rks (B1) Deposits (B2) sits (B3) or Crust (B4) sits (B5) to Visible on Aerial Imagery /egetated Concave Surfar	y (B7)	Water-Stained Aquatic Fauna True Aquatic I X Hydrogen Sut Oxidized Rhiz Presence of R Recent Iron R	d Leaves (E a (B13) Plants (B14 fide Odor (ospheres c Reduced Iro eduction in rface (C7) I Data (D9)	i) C1) on Living Ro n (C4) Tilled Soils		Surface Draina Dry-So Crayfi Satura Sturte Geom	ce Soil Cracks (B6) age Patterns (B10) eason Water Table (C2) sh Burrows (C8) ation Visible on Aerial Imagery (C9) ed or Stressed Plants (D1) orphic Position (D2)
Vetland Hy rimary India Surface W High Wate Saturation Water Mar Sediment Drift Depo Algal Mato Iron Depos Inundation Sparsely V ield Obser	drology Indicators: cators (minimum of o /ater (A1) er Table (A2) (A3) rks (B1) Deposits (B2) sits (B3) or Crust (B4) sits (B5) n Visible on Aerial Imagery /egetated Concave Surfar vations:	y (B7) ce (B8)	Water-Stained Aquatic Fauna True Aquatic I X Hydrogen Sul Oxidized Rhiz Presence of R Recent Iron R Gauge or Wel Other (Explain	d Leaves (E a (B13) Plants (B14 fide Odor (ospheres c Reduced Iro eduction in rface (C7) I Data (D9)	t) C1) n Living Ro n (C4) Tilled Soils		Surface Draina Dry-So Crayfi Satura Sturte Geom	ce Soil Cracks (B6) age Patterns (B10) eason Water Table (C2) sh Burrows (C8) ation Visible on Aerial Imagery (C9) ed or Stressed Plants (D1) orphic Position (D2)
Vetland Hy rimary India Surface W X High Water X Saturation Water Mar Sediment Drift Depo Algal Mat of Iron Depos Inundation Sparsely V Cield Obser Surface Wat	drology Indicators: cators (minimum of o /ater (A1) er Table (A2) (A3) rks (B1) Deposits (B2) sits (B3) or Crust (B4) sits (B5) n Visible on Aerial Imageny /egetated Concave Surfar vations: er Present Ye	y (B7) ce (B8) 2S	Water-Stained Aquatic Fauna True Aquatic Fauna X Hydrogen Suf Oxidized Rhiz Presence of F Recent Iron R Thin Muck Su Gauge or Wel Other (Explain No X Du	d Leaves (E a (B13) Plants (B14 fide Odor (f oospheres c Reduced Irc eduction in rface (C7) I Data (D9) h in Remark	n Living Ro n Living Ro n (C4) Tilled Soils (s)		Surface Draina Dry-So Crayfi Satura Sturte Geom	ce Soil Cracks (B6) age Patterns (B10) eason Water Table (C2) sh Burrows (C8) ation Visible on Aerial Imagery (C9) ed or Stressed Plants (D1) orphic Position (D2)
Primary India Surface W X High Wate X Saturation Water Mar Sediment Drift Depo Algal Mat of Iron Depos Inundation Sparsely V Field Obser Surface Wat Vater Table Saturation P	drology Indicators: cators (minimum of o /ater (A1) er Table (A2) (A3) rks (B1) Deposits (B2) sits (B3) or Crust (B4) sits (B5) n Visible on Aerial Imagery /egetated Concave Surfar vations: er Present Ye Present Ye resent Ye	y (B7) ce (B8) es X	Water-Stained Aquatic Fauna True Aquatic I X Hydrogen Suf Oxidized Rhiz Presence of F Recent Iron R Thin Muck Su Gauge or Wel Other (Explain No X Du	d Leaves (E a (B13) Plants (B14 fide Odor (oospheres c Reduced Iro eduction in rface (C7) I Data (D9) n in Remark	n Living Ro n Living Ro n (C4) Tilled Soils (s) nes):	s (C6)	Surface Draina Dry-So Crayfi Satura Sturte Geom	ce Soil Cracks (B6) age Patterns (B10) eason Water Table (C2) sh Burrows (C8) ation Visible on Aerial Imagery (C9) ed or Stressed Plants (D1) iorphic Position (D2) Neutral Test (D5)
Vetland Hy Primary India Surface W X High Water X Saturation Water Mar Sediment Drift Depos Inon Depos Inon Depos Inundation Sparsely V Field Obser Surface Wat Vater Table Saturation P includes cal	drology Indicators: cators (minimum of o /ater (A1) er Table (A2) (A3) rks (B1) Deposits (B2) sits (B3) or Crust (B4) sits (B5) n Visible on Aerial Imagery /egetated Concave Surfar vations: er Present Ye Present Ye	y (B7) ce (B8) es X es X	Water-Stained Aquatic Fauna True Aquatic Fauna X Hydrogen Sul Oxidized Rhiz Presence of F Recent Iron R Thin Muck Su Gauge or Wel Other (Explain No X Du No Du No Du	d Leaves (E a (B13) Plants (B14 fide Odor ((ospheres c Reduced Irc eduction in rface (C7) I Data (D9) n in Remark opth (inck epth (inck epth (inck	2) C1) on Living Ro n (C4) Tilled Soils (S) (S) (C4) (C4) (C4) (C4) (C4) (C4) (C4) (C4	s (C6)	Wetland Hydrolo	ce Soil Cracks (B6) age Patterns (B10) eason Water Table (C2) sh Burrows (C8) ation Visible on Aerial Imagery (C9) ed or Stressed Plants (D1) iorphic Position (D2) Neutral Test (D5)

WETLAND DETERMINATION DATA FORM – Midwest Region

Project/Site: Sifford-Ruble Phase 2 Project	City/County: Fairfield County Sampling Date: 10/03/2023
Applicant/Owner: AEP	State: OH Sampling SP04
Investigator(s): Chastain/Casey	Section, Township, Range: S5, T014N, R019W
Landform (hillside, terrace, etc.): Hillside	Local relief (concave, convex, none): Convex Slope %: 20
Subregion (LRR or MLRA): LRR M, MLRA La	at: <u>39.726811</u> Long: <u>-82.687747</u> Datum: WGS84
Soil Map Unit Name: Marengo clay loam	NWI classification:
Are climatic / hydrologic conditions on the site typical for	or this time of year? Yes X No (If no, explain in Remarks.)
Are Vegetation, Soil, or Hydrology	significantly disturbed? Are "Normal Circumstances" present? Yes X No
Are Vegetation, Soil, or Hydrology	naturally problematic? (If needed, explain any answers in Remarks.)
SUMMARY OF FINDINGS – Attach site map s	howing sampling point locations, transects, important features, etc.
Hydrophytic Vegetation Present? Yes	NoX Is the Sampled Area
Hydric Soil Present? Yes	No within a Wetland? Yes No X
Wetland Hydrology Present? Yes	NoX
Remarks: (Explain alternative procedures here or in a	separate report.)

VEGETATION – Use scientific names of plants.

00.5	Absolute	Dominant	Indicator					
<u>Tree Stratum</u> (Plot size: <u>30 ft</u>)	<u>% Cover</u>	<u>Species</u>	<u>Status</u>	Dominance Tes	t worksheet:			
1				Number of Domi	hant Species			
2				That Are OBL, F			0	(A)
3								
4				Total Number of			2	(D)
5			_	Species Across A	All Strata.		2	(B)
	0			Percent of Domir	ant Species			
<u>Sapling/Shrub Stratum</u> (Plot size: <u>15 ft</u>)				That Are OBL, F	ACW, or FAC	: _	0	(A/B)
1				Prevalence Inde	x workshee	t:		
2				Total % Co	ver of:	М	ultiply by:	
3.				OBL species	0	x 1 =	0	
4				FACW species	0	x 2 =	0	
5				FAC species	15	x 3 =	45	
	0	= Total Cover		FACU species	70	x 4 =	280	
<u>Herb Stratum</u> (Plot size: <u>5 ft</u>)				-				
1. Cirsium arvense	25	Yes	FACU	UPL species		x 5 =	75	
2. Trifolium repens	25	Yes	FACU	Column Totals:	100	(A)	400	<u>(</u> B)
3. <u>Setaria pumila</u>		No	FAC	Prevalenc	e Index = B/A	4 =	4	
4. Daucus carota	15	No	UPL	Hydrophytic Ve	getation Indi	cators:		
5. <u>Sorghum halepense</u>	10	No	FACU	1 - Rapid T	est for Hydro	phytic V	egetation	
6. <u>Taraxacum officinale</u>	10	No	FACU	2 - Dominai	nce Test is >	50%		
7				3 - Prevaler	nce Index is ≤	≤3.0¹		
8		. <u> </u>		4 - Morphol				
9		<u> </u>		(Provide support	ing data in Remai	rks or on a	separate she	et)
10				Problemation	e Hydrophytic	: Vegeta	tion ¹ (Exp	lain)
<u>Woody Vine Stratum</u> (Plot size: <u>30 ft</u>)	100	= Total Cover		¹ Indicators of hydric soi disturbed or problemation		Irology mus	t be present	, unless
1				Hydrophytic				
2				Vegetation				
	0	= Total Cover		Present?	Yes	No	X	
Remarks: (Include photo numbers here or on a sen	arate sheet)							

photo numbers here or on a separate sheet.)

SOIL

Profile Description: (Describe to the Depth Matrix	•	x Feature				lucators.
inches) Color (moist) %		%	Type ¹	Loc ²	Texture	Remarks
0-16 10YR 3/4 10	<u> </u>				Clay Loam	
					=	
¹ Type: C=Concentration, D=Depletion	, RM=Reduced Matrix,	MS=Mask	ked Sand	d Grains		re Lining, M=Matrix.
lydric Soil Indicators:					Indicators for	r Problematic Hydric Soils ³ :
Histosol (A1)	Sandy Gleyed N	/latrix (S4)			Coast Prair	ie Redox (A16)
Histic Epipedon (A2)	Sandy Redox (S	S5)			Iron-Manga	anese Masses (F12)
Black Histic (A3)	Stripped Matrix	(S6)			Red Paren	t Material (F21)
Hydrogen Sulfide (A4)	Dark Surface (S	7)			Very Shallo	ow Dark Surface (F22)
Stratified Layers (A5)	Loamy Mucky M	lineral (F1)			Other (Exp	lain in Remarks)
2 cm Muck (A10)	Loamy Gleyed N	Matrix (F2)				
Depleted Below Dark Surface (A11)	Depleted Matrix	(F3)				
Thick Dark Surface (A12)	Redox Dark Sur	face (F6)				
Sandy Mucky Mineral (S1)	Depleted Dark S	Surface (F7))			
5 cm Mucky Peat or Peat (S3)	Rodov Doprossi	(50)				
	Redox Depressi	ons (F8)				
Restrictive Layer (if observed):	Redox Depressi	ons (F8)				
		ons (F8)				
Restrictive Layer (if observed):		ons (F8)			Hydric Soil Present	? Yes No _ ^X
Restrictive Layer (if observed): Type:		ons (F8)			Hydric Soil Present	? Yes <u>No X</u>
Restrictive Layer (if observed): Type: Depth (inches):		ons (F8)			Hydric Soil Present	? Yes <u>No X</u>
Restrictive Layer (if observed): Type: Depth (inches):		ons (F8)			Hydric Soil Present	? Yes <u>No X</u>
Restrictive Layer (if observed): Type: Depth (inches): Remarks:	Redux Depressi	ons (F8)			Hydric Soil Present	? Yes <u>No X</u>
Restrictive Layer (if observed): Type: Depth (inches): Remarks: YDROLOGY	Redux Depressi	ons (F8)			Hydric Soil Present	? Yes <u>No X</u>
Restrictive Layer (if observed): Type: Depth (inches): Remarks: YDROLOGY Wetland Hydrology Indicators:						? Yes <u>No X</u>
Restrictive Layer (if observed): Type: Depth (inches): Remarks: YDROLOGY Vetland Hydrology Indicators: Primary Indicators (minimum of one is					Secondary Indica	
Restrictive Layer (if observed): Type: Depth (inches): Remarks: YDROLOGY Vetland Hydrology Indicators: Primary Indicators (minimum of one is Surface Water (A1)	required; check all that	apply) d Leaves (B9))		Secondary Indica	ators (minimum of two required)
Restrictive Layer (if observed): Type: Depth (inches): Depth (inches): Remarks: YDROLOGY Vetland Hydrology Indicators: Primary Indicators (minimum of one is Surface Water (A1) High Water Table (A2)	required; check all that Water-Stained Aquatic Fauna	<u>applγ)</u> I Leaves (B9 a (B13)))		<u>Secondary Indica</u> Surface Soil Drainage Pa	ators (minimum of two required) Cracks (B6)
Restrictive Layer (if observed): Type: Depth (inches): Depth (inches): Remarks: YDROLOGY Vetland Hydrology Indicators: Primary Indicators (minimum of one is Surface Water (A1) High Water Table (A2) Saturation (A3)	required; check all that	<u>applγ)</u> I Leaves (B9 a (B13)))		<u>Secondary Indica</u> Surface Soil Drainage Pa	ators (minimum of two required) Cracks (B6) atterns (B10) Water Table (C2)
Restrictive Layer (if observed): Type: Depth (inches): Depth semarks: YDROLOGY Vetland Hydrology Indicators: Primary Indicators (minimum of one is Surface Water (A1) High Water Table (A2) Saturation (A3) Water Marks (B1)	required; check all that Water-Stained Aquatic Fauna True Aquatic F Hydrogen Sulf	<u>apply)</u> I Leaves (B9 a (B13) Plants (B14) fide Odor (C	1)		Secondary Indica Surface Soil Drainage Pa Dry-Season Crayfish Bu	ators (minimum of two required) Cracks (B6) atterns (B10) Water Table (C2)
Restrictive Layer (if observed): Type: Depth (inches): Depth (inches): Remarks: YDROLOGY Vetland Hydrology Indicators: Primary Indicators (minimum of one is Surface Water (A1) High Water Table (A2) Saturation (A3) Water Marks (B1) Sediment Deposits (B2)	required; check all that Water-Stained Aquatic Fauna True Aquatic F	<u>apply)</u> I Leaves (B9 a (B13) Plants (B14) fide Odor (C	1)	uots (C3)	Secondary Indica Surface Soil Drainage Pa Dry-Season Crayfish Bui Saturation V	ators (minimum of two required) Cracks (B6) atterns (B10) Water Table (C2) rrows (C8)
Restrictive Layer (if observed): Type:	required; check all that Water-Stained Aquatic Fauna True Aquatic F Hydrogen Sulf Oxidized Rhiz Presence of R	apply) d Leaves (B9 a (B13) Plants (B14) fide Odor (C ospheres on Reduced Iron	1) Living Ro (C4)		Secondary Indica Surface Soil Drainage Pa Dry-Season Crayfish Bur Saturation V Stunted or S	ators (minimum of two required) Cracks (B6) atterns (B10) Water Table (C2) rrows (C8) 'isible on Aerial Imagery (C9)
Restrictive Layer (if observed): Type: Depth (inches): Depth (inches): Remarks: YDROLOGY Vetland Hydrology Indicators: Primary Indicators (minimum of one is Surface Water (A1) High Water Table (A2) Saturation (A3) Water Marks (B1) Sediment Deposits (B2) Drift Deposits (B3) Algal Mat or Crust (B4)	required; check all that Water-Stained Aquatic Fauna True Aquatic F Hydrogen Sulf Oxidized Rhiz	apply) d Leaves (B9 a (B13) Plants (B14) fide Odor (C ospheres on Reduced Iron	1) Living Ro (C4)		Secondary Indica Surface Soil Drainage Pa Dry-Season Crayfish Bur Saturation V Stunted or S	ators (minimum of two required) Cracks (B6) atterns (B10) Water Table (C2) rrows (C8) fisible on Aerial Imagery (C9) Stressed Plants (D1) : Position (D2)
Restrictive Layer (if observed): Type: Depth (inches): Depth (inches): Remarks: YDROLOGY Wetland Hydrology Indicators: Primary Indicators (minimum of one is Surface Water (A1) High Water Table (A2) Saturation (A3) Water Marks (B1) Sediment Deposits (B2) Drift Deposits (B3) Algal Mat or Crust (B4) Iron Deposits (B5)	required; check all that Water-Stained Aquatic Fauna True Aquatic F Hydrogen Sulf Oxidized Rhiz Presence of R Recent Iron R Thin Muck Su	apply) I Leaves (B9 a (B13) Plants (B14) fide Odor (C ospheres on Reduced Iron eduction in T rface (C7)	1) Living Ro (C4)		Secondary Indica Surface Soil Drainage Pa Dry-Season Crayfish Bur Saturation V Stunted or S Geomorphic	ators (minimum of two required) Cracks (B6) atterns (B10) Water Table (C2) rrows (C8) fisible on Aerial Imagery (C9) Stressed Plants (D1) : Position (D2)
Restrictive Layer (if observed): Type: Depth (inches): Depth (inches): Remarks: YDROLOGY Wetland Hydrology Indicators: Primary Indicators (minimum of one is Surface Water (A1) High Water Table (A2) Saturation (A3) Water Marks (B1) Sediment Deposits (B2) Drift Deposits (B3) Algal Mat or Crust (B4) Iron Deposits (B5) Inundation Visible on Aerial Imagery (B7)	required; check all that Water-Stained Aquatic Fauna True Aquatic F Hydrogen Sulf Oxidized Rhiz Presence of R Recent Iron R Gauge or Wel	apply) I Leaves (B9 a (B13) Plants (B14) fide Odor (C ospheres on Reduced Iron eduction in T rface (C7)	1) Living Ro (C4)		Secondary Indica Surface Soil Drainage Pa Dry-Season Crayfish Bur Saturation V Stunted or S Geomorphic	ators (minimum of two required) Cracks (B6) atterns (B10) Water Table (C2) rrows (C8) fisible on Aerial Imagery (C9) Stressed Plants (D1) : Position (D2)
Restrictive Layer (if observed): Type: Depth (inches): Remarks: YDROLOGY Wetland Hydrology Indicators: Primary Indicators (minimum of one is Surface Water (A1) High Water Table (A2) Saturation (A3) Water Marks (B1) Sediment Deposits (B2) Drift Deposits (B3) Algal Mat or Crust (B4) Iron Deposits (B5) Inundation Visible on Aerial Imagery (B7) Sparsely Vegetated Concave Surface (B8)	required; check all that Water-Stained Aquatic Fauna True Aquatic F Hydrogen Sulf Oxidized Rhiz Presence of R Recent Iron R Gauge or Wel	apply) d Leaves (B9 a (B13) Plants (B14) fide Odor (C ospheres on Reduced Iron eduction in T rface (C7) I Data (D9)	1) Living Ro (C4) Filled Soils		Secondary Indica Surface Soil Drainage Pa Dry-Season Crayfish Bur Saturation V Stunted or S Geomorphic	ators (minimum of two required) Cracks (B6) atterns (B10) Water Table (C2) rrows (C8) fisible on Aerial Imagery (C9) Stressed Plants (D1) : Position (D2)
Restrictive Layer (if observed): Type: Depth (inches): Remarks: YDROLOGY Wetland Hydrology Indicators: Primary Indicators (minimum of one is Surface Water (A1) High Water Table (A2) Saturation (A3) Water Marks (B1) Sediment Deposits (B2) Drift Deposits (B3) Algal Mat or Crust (B4) Iron Deposits (B5) Inundation Visible on Aerial Imagery (B7) Sparsely Vegetated Concave Surface (B8)	required; check all that Water-Stained Aquatic Fauna True Aquatic F Hydrogen Sulf Oxidized Rhiz Oxidized Rhiz Presence of R Recent Iron R Thin Muck Sul Gauge or Well Other (Explain	apply) d Leaves (B9 a (B13) Plants (B14) fide Odor (C ospheres on Reduced Iron eduction in T rface (C7) I Data (D9) n in Remarks	1) I Living Ro (C4) Filled Soils		Secondary Indica Surface Soil Drainage Pa Dry-Season Crayfish Bur Saturation V Stunted or S Geomorphic	ators (minimum of two required) Cracks (B6) atterns (B10) Water Table (C2) rrows (C8) fisible on Aerial Imagery (C9) Stressed Plants (D1) : Position (D2)
Restrictive Layer (if observed): Type: Depth (inches): Remarks: YDROLOGY Wetland Hydrology Indicators: Primary Indicators (minimum of one is Surface Water (A1) High Water Table (A2) Saturation (A3) Water Marks (B1) Sediment Deposits (B2) Drift Deposits (B3) Algal Mat or Crust (B4) Iron Deposits (B5) Inundation Visible on Aerial Imagery (B7) Sparsely Vegetated Concave Surface (B8) Field Observations: Surface Water Present	required; check all that Water-Stained Aquatic Fauna True Aquatic F Hydrogen Sulf Oxidized Rhiz Presence of R Recent Iron Re Thin Muck Sul Gauge or Well Other (Explain No X De	apply) d Leaves (B9 a (B13) Plants (B14) fide Odor (C ospheres on eduction in T rface (C7) I Data (D9) n in Remarks epth (inche	1) Living Rc (C4) Filled Soils 5)		Secondary Indica Surface Soil Drainage Pa Dry-Season Crayfish Bur Saturation V Stunted or S Geomorphic	ators (minimum of two required) Cracks (B6) atterns (B10) Water Table (C2) rrows (C8) fisible on Aerial Imagery (C9) Stressed Plants (D1) : Position (D2)
Restrictive Layer (if observed): Type: Depth (inches): Remarks: YDROLOGY Wetland Hydrology Indicators: Primary Indicators (minimum of one is Surface Water (A1) High Water Table (A2) Saturation (A3) Water Marks (B1) Sediment Deposits (B2) Drift Deposits (B3) Algal Mat or Crust (B4) Iron Deposits (B5) Inundation Visible on Aerial Imagery (B7) Sparsely Vegetated Concave Surface (B8) Field Observations: Surface Water Present Yes Water Table Present Yes	required; check all that Water-Stained Aquatic Fauna True Aquatic Fauna United Presence of R Recent Iron R Cauge or Well Cauge or Well Cother (Explain No X De No X De	apply) d Leaves (B9 a (B13) Plants (B14) fide Odor (C ospheres on Reduced Iron eduction in T rface (C7) I Data (D9) n in Remarks epth (inche	1) Living Rc (C4) Filled Soils () (S) (C4) (C4) (C4) (C4) (C4) (C4) (C4) (C4		Secondary Indica Surface Soil Drainage Pa Dry-Season Crayfish Bur Saturation V Stunted or S Geomorphic	ators (minimum of two required) Cracks (B6) atterns (B10) Water Table (C2) rrows (C8) fisible on Aerial Imagery (C9) Stressed Plants (D1) : Position (D2)
Restrictive Layer (if observed): Type: Depth (inches): Remarks: YDROLOGY Wetland Hydrology Indicators: Primary Indicators (minimum of one is Surface Water (A1) High Water Table (A2) Saturation (A3) Water Marks (B1) Sediment Deposits (B2) Drift Deposits (B3) Algal Mat or Crust (B4) Iron Deposits (B5) Inundation Visible on Aerial Imagery (B7) Sparsely Vegetated Concave Surface (B8) Field Observations: Surface Water Present Yes Mater Table Present Yes Saturation Present Yes Mater Table Present Yes Saturation Present Yes	required; check all that Water-Stained Aquatic Fauna True Aquatic F Hydrogen Sulf Oxidized Rhiz Presence of R Recent Iron R Gauge or Well Other (Explain No X De No X De No X De	apply) I Leaves (B9 a (B13) Plants (B14) fide Odor (C ospheres on Reduced Iron eduction in T rface (C7) I Data (D9) n in Remarks epth (inche epth (inche	1) Living Rc (C4) Filled Soils () es): es): es): 	s (C6)	Secondary Indica Surface Soil Drainage Pa Dry-Season Crayfish Bur Saturation V Stunted or S Geomorphic FAC-Neutra	ators (minimum of two required) Cracks (B6) atterns (B10) Water Table (C2) rrows (C8) 'isible on Aerial Imagery (C9) Stressed Plants (D1) : Position (D2) I Test (D5)
Restrictive Layer (if observed): Type: Depth (inches): Remarks: YDROLOGY Wetland Hydrology Indicators: Primary Indicators (minimum of one is Surface Water (A1) High Water Table (A2) Saturation (A3) Water Marks (B1) Sediment Deposits (B2) Drift Deposits (B3) Algal Mat or Crust (B4) Iron Deposits (B5) Inundation Visible on Aerial Imagery (B7) Sparsely Vegetated Concave Surface (B8) Field Observations: Surface Water Present Yes Nater Table Present Yes Saturation Present Yes	required; check all that Water-Stained Aquatic Fauna True Aquatic F Hydrogen Sulf Oxidized Rhiz Presence of R Recent Iron R Gauge or Well Other (Explain No X De No X De No X De	apply) I Leaves (B9 a (B13) Plants (B14) fide Odor (C ospheres on Reduced Iron eduction in T rface (C7) I Data (D9) n in Remarks epth (inche epth (inche	1) Living Rc (C4) Filled Soils () es): es): es): 	s (C6)	Secondary Indica Surface Soil Drainage Pa Dry-Season Crayfish Bur Saturation V Stunted or S Geomorphic FAC-Neutra	ators (minimum of two required) Cracks (B6) atterns (B10) Water Table (C2) rrows (C8) 'isible on Aerial Imagery (C9) Stressed Plants (D1) : Position (D2) I Test (D5)

WETLAND DETERMINATION DATA FORM – Midwest Region

Project/Site: Sifford-Ruble Phase 2 Project	City/County: Fairfield County Sampling Date: 10/03/2023
Applicant/Owner: AEP	State: OH Sampling September Septem September
Investigator(s): Chastain/Casey	Section, Township, Range: S5, T014N, R019W
Landform (hillside, terrace, etc.): Depression	Local relief (concave, convex, none): Concave Slope %: 5
Subregion (LRR or MLRA): LRR M, MLRA Lat: 3	9.726751 Long: <u>-82.687989</u> Datum: <u>WGS84</u>
Soil Map Unit Name: Marengo clay loam	NWI classification:
Are climatic / hydrologic conditions on the site typical for thi	s time of year? Yes X No (If no, explain in Remarks.)
Are Vegetation, Soil, or Hydrology	significantly disturbed? Are "Normal Circumstances" present? Yes X No
Are Vegetation, Soil, or Hydrology	naturally problematic? (If needed, explain any answers in Remarks.)
SUMMARY OF FINDINGS – Attach site map show	ing sampling point locations, transects, important features, etc.
Hydrophytic Vegetation Present? Yes	No X Is the Sampled Area
Hydric Soil Present? Yes	No X within a Wetland? Yes No X
Wetland Hydrology Present? Yes	No X
Remarks: (Explain alternative procedures here or in a sep	arate report.)

VEGETATION – Use scientific names of plants.

00 %	Absolute	Dominant	Indicator					
<u>Tree Stratum</u> (Plot size: <u>30 ft</u>)	<u>% Cover</u>	<u>Species</u>	<u>Status</u>	Dominance Test	worksheet:			
1				Number of Domin	ant Species			
2				That Are OBL, FA	•	:	0	(A)
3								-
4				Total Number of E Species Across A			2	(B)
5					n otrata.		2	
	0			Percent of Domina				
<u>Sapling/Shrub Stratum</u> (Plot size: <u>15 ft</u>)		_		That Are OBL, FA	CW, or FAC	: <u> </u>	0	(A/B)
1				Prevalence Index	k worksheet	:		
2				Total % Cov	er of:	Mu	Itiply by:	
3.				OBL species	0	x 1 =	0	
4				FACW species	5	x 2 =	10	
5		·		FAC species	10	x 3 =	30	
	0	= Total Cover		FACU species	65	x 4 =	260	
<u>Herb Stratum</u> (Plot size: <u>5 ft</u>)				UPL species		x 5 =	0	_
1. Cichorium intybus	30	Yes	FACU	· -				
2. Setaria faberi	20	Yes	FACU	Column Totals:	80	(A)	300	<u>(</u> B)
3. <u>Setaria pumila</u>	10	No	FAC	Prevalence	e Index = B/A	.= .	3.75	
4. <u>Cirsium arvense</u>	10	No	FACU	Hydrophytic Veg	etation Indi	cators:		
5. <u>Echinochloa crusgalli</u>	5	No	FACW	<u>-</u> 1 - Rapid Te	st for Hydrop	ohytic Ve	egetation	
6. <u>Sorghum halepense</u>	5	No	FACU	2 - Dominan	ce Test is >5	50%		
7				3 - Prevalen	ce Index is ≤	3.0 ¹		
8				4 - Morpholo				
9		·		(Provide supportin	•			,
10		<u> </u>		Problematic	Hydrophytic	Vegetat	ion ¹ (Exp	ain)
<u>Woody Vine Stratum</u> (Plot size: <u>30 ft</u>)	80	= Total Cover		¹ Indicators of hydric soil a disturbed or problematic.		rology mus	t be present,	unless
1				Hydrophytic				
2				Vegetation				
	0	= Total Cover		Present?	Yes	- No	X	
Remarks: (Include photo numbers here or on a sen	arate sheet)							

e photo numbers here or on a separate sheet.)

SOIL

Hydric Soil Indicators: Indicators	indicator or confirm the absence of indicators.)
0-16 10YR 5/3 50 Clay Loam 0-16 10YR 5/6 50 Clay Loam 0 10 10YR 5/6 10YR 10 1 10 10 10 10 10 1 10 10 10 10 10 1 10 10 10 10 10 10 1 10 10 10 10 10 10 10 10 10 10	
0-16 10YR 5/6 50 Clay Loam	
"Type: C=Concentration, D=Depletion, RM=Reduced Matrix, MS=Masked Sand Grains. *Location: PL= Hydric Soll Indicators: Indicators	
Hydric Soil Indicators: Indicators	Clay Loam Soil with fill
Hydric Soil Indicators: Indicators	
Histosol (A1) Sandy Gleyed Matrix (S4) Coast F Histic Epipedon (A2) Sandy Redox (S5) Iron-Mathematical Sandy Mucka (S7) Very S1 Stratified Layers (A5) Loamy Mucky Mineral (F1) Other (I Other (I 2 cm Muck (A10) Loamy Gleyed Matrix (F2) Depleted Balow Dark Surface (A11) Depleted Matrix (F3) Thick Dark Surface (A12) Redox Dark Surface (F6) Sandy Mucky Mineral (S1) Depleted Dark Surface (F7) 5 cm Mucky Peat or Peat (S3) Redox Depressions (F8) Restrictive Layer (if observed): Type: Type:	
Histic Epipedon (A2) Sandy Redox (S5) Iron-Mathematical Stripped Matrix (S6) Iron-Mathematical Stripped Matrix (S6) Red Pathematical Stripped Matrix (S6) Red Pathematical Stripped Matrix (S6) Iron-Mathematical Stripped Matrix (S6) Iron-Mathematical Stripped Matrix (S6) Iron-Mathematical Stripped Matrix (S6) Iron-Mathematical Stripped Matrix (S7) Very S1 Stratified Layers (A5) Loamy Mucky Mineral (F1) Other (I Other (I 2 cm Muck (A10) Loamy Gleyed Matrix (F2) Depleted Matrix (F3) Iron-Mathematical Stripped Matrix (F3) Thick Dark Surface (A12) Redox Dark Surface (F7) Stripped Matrix (F3) Redox Dark Surface (F7) 5 cm Mucky Peat or Peat (S3) Redox Depressions (F8) Restrictive Layer (if observed): Trype: Type:	Indicators for Problematic Hydric Soils ³ :
Black Histic (A3) Stripped Matrix (S6) Red Pa Hydrogen Sulfide (A4) Dark Surface (S7) Very St Stratified Layers (A5) Loamy Mucky Mineral (F1) Other (f2) Depleted Below Dark Surface (A11) Depleted Matrix (F2) Depleted Matrix (F3) Thick Dark Surface (A12) Redox Dark Surface (F6) Sandy Mucky Mineral (S1) Depleted Dark Surface (F7) 5 cm Mucky Peat or Peat (S3) Redox Depressions (F8) Restrictive Layer (if observed): Type: Type:	Coast Prairie Redox (A16)
Hydrogen Sulfide (A4) Dark Surface (S7) Very Si Stratified Layers (A5) Loamy Mucky Mineral (F1) Other (I 2 cm Muck (A10) Loamy Gleyed Matrix (F2) Depleted Below Dark Surface (A11) Depleted Matrix (F3) Thick Dark Surface (A12) Redox Dark Surface (F6) Sandy Mucky Mineral (S1) Depleted Dark Surface (F7) 5 cm Mucky Peat or Peat (S3) Redox Depressions (F8) Hydric Soil Press Restrictive Layer (if observed): Type: Depth (inches): Hydric Soil Press Remarks: Permarks: Secondary In Surface Water (A1) Surface Water (A1) Surface (B9) Surface Water (A1)	Iron-Manganese Masses (F12)
Stratified Layers (A5) Loamy Mucky Mineral (F1) Other (I 2 cm Muck (A10) Loamy Gleyed Matrix (F2) Depleted Below Dark Surface (A11) Depleted Matrix (F3) Thick Dark Surface (A12) Redox Dark Surface (F6) Sandy Mucky Mineral (S1) Depleted Dark Surface (F7) 5 cm Mucky Peat or Peat (S3) Redox Depressions (F8) Restrictive Layer (if observed): Type: Depth (inches): Hydric Soil Press Permarks: Hydric Soil Press Method Matrix (A1)	Red Parent Material (F21)
2 cm Muck (A10) Loamy Gleyed Matrix (F2) Depleted Below Dark Surface (A11) Depleted Matrix (F3) Thick Dark Surface (A12) Redox Dark Surface (F6) Sandy Mucky Mineral (S1) Depleted Dark Surface (F7) 5 cm Mucky Pet or Peat (S3) Redox Dark Surface (F7) 5 cm Mucky Pet or Peat (S3) Redox Depressions (F8) Hydric Soil Pressions (F8) Restrictive Layer (if observed): Type:	Very Shallow Dark Surface (F22)
	Other (Explain in Remarks)
Restrictive Layer (if observed): Type:	
Type:	
Depth (inches): Hydric Soil Pres Remarks: HYDROLOGY Wetland Hydrology Indicators: Secondary In Primary Indicators (minimum of one is required; check all that apply) Surface Surface Water (A1) Water-Stained Leaves (B9) Drainag High Water Table (A2) Aquatic Fauna (B13) Dry-Sea Saturation (A3) True Aquatic Plants (B14) Crayfish Water Marks (B1) Hydrogen Sulfde Odor (C1) Saturation Sediment Deposits (B2) Oxidized Rhizospheres on Living Roots (C3) Stunted Drift Deposits (B3) Presence of Reduced Iron (C4) Geomor Algal Mat or Crust (B4) Recent Iron Reduction in Tilled Soils (C6) FAC-Ne Iron Deposits (B5) Thin Muck Surface (C7) Inundation Visible on Aerial Imagery (B7) Gauge or Well Data (D9) Sparsely Vegetated Concave Surface (B8) Other (Explain in Remarks) Metland Hydrology Field Observations: No X Depth (inches): Metland Hydrology Saturation Present Yes No X Depth (inches): Metland Hydrology	
Remarks: Image: Constraint of the second arrow of the second	Hydric Soil Present? Yes No X
HYDROLOGY Wetland Hydrology Indicators: Secondary In Primary Indicators (minimum of one is required; check all that apply) Surface	
Wetland Hydrology Indicators: Secondary In Primary Indicators (minimum of one is required; check all that apply)	
Wetland Hydrology Indicators: Secondary In Primary Indicators (minimum of one is required; check all that apply)	
Wetland Hydrology Indicators: Secondary In Primary Indicators (minimum of one is required; check all that apply)	
Primary Indicators (minimum of one is required; check all that apply)	
Surface Water (A1)	Secondary Indicators (minimum of two required)
High Water Table (A2)	Surface Soil Cracks (B6)
Saturation (A3)	
Water Marks (B1) Hydrogen Sulfide Odor (C1) Saturative Sediment Deposits (B2) Oxidized Rhizospheres on Living Roots (C3) Stunted Drift Deposits (B3) Presence of Reduced Iron (C4) Geomor Algal Mat or Crust (B4) Recent Iron Reduction in Tilled Soils (C6) FAC-Ne Iron Deposits (B5) Thin Muck Surface (C7) Gauge or Well Data (D9) Sparsely Vegetated Concave Surface (B8) Other (Explain in Remarks) Staturative Field Observations: No X Depth (inches): Wetland Hydrology Saturation Present Yes No X Depth (inches): Wetland Hydrology Saturation Present Yes No X Depth (inches): Wetland Hydrology	Dry-Season Water Table (C2)
	Crayfish Burrows (C8) 1) Saturation Visible on Aerial Imagery (C9)
Drift Deposits (B3) Presence of Reduced Iron (C4) Geomor Algal Mat or Crust (B4) Recent Iron Reduction in Tilled Soils (C6) FAC-Ne Iron Deposits (B5) Thin Muck Surface (C7) Gauge or Well Data (D9)	
Algal Mat or Crust (B4) Recent Iron Reduction in Tilled Soils (C6) FAC-Ne Iron Deposits (B5) Thin Muck Surface (C7) Gauge or Well Data (D9) Gauge or Well Data (D9) Sparsely Vegetated Concave Surface (B8) Other (Explain in Remarks)	
Iron Deposits (B5) Thin Muck Surface (C7) Inundation Visible on Aerial Imagery (B7) Gauge or Well Data (D9) Sparsely Vegetated Concave Surface (B8) Other (Explain in Remarks) Field Observations:	
Sparsely Vegetated Concave Surface (B8) Other (Explain in Remarks) Field Observations: Surface Water Present Yes Surface Water Present Yes No X Depth (inches): Water Table Present Yes No X Depth (inches): Wetland Hydrology Saturation Present Yes No X Depth (inches): Wetland Hydrology	<u> </u>
Field Observations: Surface Water Present Yes No X Depth (inches): Wetland Hydrology Water Table Present Yes No X Depth (inches): Wetland Hydrology Saturation Present Yes No X Depth (inches): Wetland Hydrology (includes capillary fringe) Ves No X Depth (inches): Wetland Hydrology	
Surface Water Present Yes No X Depth (inches): Water Water Table Present Yes No X Depth (inches): Water Water Saturation Present Yes No X Depth (inches): Wetland Hydrology (includes capillary fringe) Wetland Hydrology Wetland Hydrology	
Water Table Present Yes No X Depth (inches): Saturation Present Yes No X Depth (inches): (includes capillary fringe) Wetland Hydrology	
Saturation Present Yes No X Depth (inches): (includes capillary fringe) Wetland Hydrology	
(includes capillary fringe)	
Describe Recorded Data (stream gauge, monitoring well, aerial photos, previous inspections), if available:	^{es):} Wetland Hydrology Present? YesNo _X
	previous inspections), if available:
Remarks:	

Data Forms November 29, 2023

D.2 ORAM DATA FORMS

	Ohio Rapid Assessment Metho 10 Page Form for Wetland Cat	
Version 5.0	Background Information Scoring Boundary Worksheet Narrative Rating Field Form Quantitative Rating ORAM Summary Worksheet Wetland Categorization Worksheet	Ohio EPA, Division of Surface Water Final: February 1, 2001

Instructions

The investigator is *STRONGLY URGED* to read the Manual for Using the Ohio Rapid Assessment Method for Wetlands for further elaboration and discussion of the questions below prior to using the rating forms.

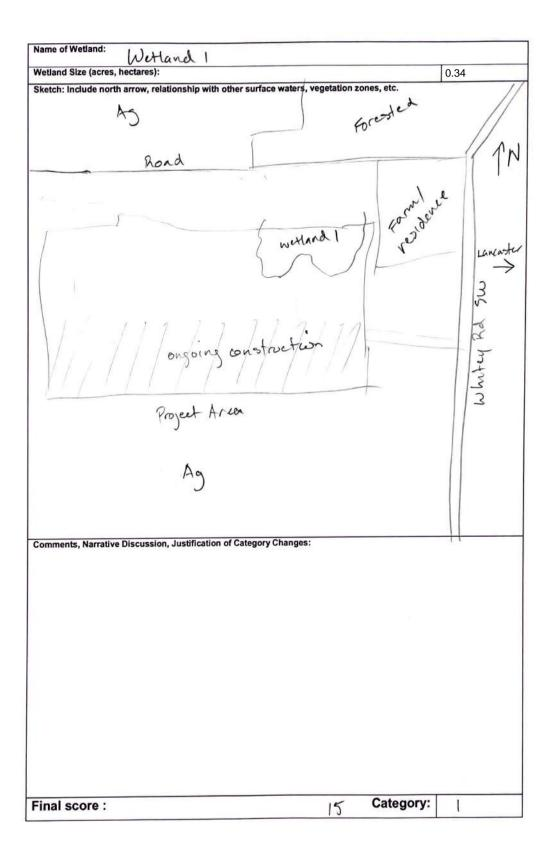
The Narrative Rating is designed to categorize a wetland or to provide alerts to the Rater based on the presence or possible presence of threatened or endangered species. The presence or proximity of such species is often an indicator of the quality and lack of disturbance of the wetland being evaluated. In addition, it is designed to categorize certain wetlands as very low quality (Category 1) or very high quality (Category 3) regardless of the wetland's score on the Quantitative Rating. In addition, the Narrative Rating also alerts the investigator that a particular wetland *may* be a Category 3 wetland, again, regardless of the wetland's score on the Quantitative Rating.

It is *VERY IMPORTANT* to properly and thoroughly answer each of the questions in the ORAM in order to properly categorize a wetland. To *properly* answer all the questions, the boundaries of the wetland being assessed must be correctly identified. Refer to Scoring Boundary worksheet and the User's Manual for a discussion of how to determine the "scoring boundaries." In some instances, the scoring boundaries may differ from the "jurisdictional boundaries."

Refer to the most recent ORAM Score Calibration Report for the scoring breakpoints between wetland categories. The most recent version of this document is posted on Ohio EPA's Division of Surface Water web page at: <u>http://www.epa.ohio.gov/dsw/wetlands/WetlandEcologySection.aspx</u>

Background Information

Name:	Cyms Chastain	
Date:		
Affiliation:	10/3/23	
Annauon.	Stantec	
Address:	Alliance Rd Suite 300 Cincinnati	Ohio 45242
Phone Number:	513-942-8207	
e-mail address:	Cyrus. Chastain C Stantee. con	и
Name of Wetland:	Wetland 1	
Vegetation Communit(ies):	PEM	
HGM Class(es):	Depressional	
Location of Wetland: Includ	de map, address, north arrow, landmarks, distances, roads, etc.	
ΥN	Project free While Per Sculter	caster, OH
	188	
N MARCHAR	a second s	and the support
Lat/Long or UTM Coordinate	39.727104, - 82.697084	
USGS Quad Name	manda, OH	
County	irfield county	
Taunahin	cenfield township (TO14N	
Section and Subsection	LO19W. 55	
Hydrologic Unit Code	50302040401	
Site Visit	7	
National Wetland Inventory M	N/A	
Ohio Wetland Inventory Map		
Soil Survey Marengo		
	Sec ecological Report	



Scoring Boundary Worksheet

INSTRUCTIONS. The initial step in completing the ORAM is to identify the "scoring boundaries" of the wetland being rated. In many instances this determination will be relatively easy and the scoring boundaries will coincide with the "jurisdictional boundaries." For example, the scoring boundary of an isolated cattail marsh located in the middle of a farm field will likely be the same as that wetland's jurisdictional boundaries. In other instances, however, the scoring boundary will not be as easily determined. Wetlands that are small or isolated from other surface waters often form large contiguous areas or heterogeneous complexes of wetland and upland. In separating wetlands for scoring purposes, the hydrologic regime of the wetland is the main criterion that should be used. Boundaries between contiguous or connected wetlands should be established where the volume, flow, or velocity of water moving through the wetland changes significantly. Areas with a high degree of hydrologic interaction should be scored as a single wetland. In determining a wetland's scoring boundaries, use the guidelines in the ORAM Manual Section 5.0. In certain instances, it may be difficult to establish the scoring boundary for the wetland being rated. These problem situations include wetlands that form a patchwork on the landscape, wetlands divided by artificial boundaries like property fences, roads, or railroad embankments, wetlands that are contiguous with streams, lakes, or rivers, and estuarine or coastal wetlands. These situations are discussed below, however, it is recommended that Rater contact Ohio EPA, Division of Surface Water, 401/Wetlands Section if there are additional questions or a need for further clarification of the appropriate scoring boundaries of a particular wetland.

#	Steps in properly establishing scoring boundaries	done?	not applicable
Step 1	Identify the wetland area of interest. This may be the site of a proposed impact, a reference site, conservation site, etc.	1	
Step 2	Identify the locations where there is physical evidence that hydrology changes rapidly. Such evidence includes both natural and human- induced changes including, constrictions caused by berms or dikes, points where the water velocity changes rapidly at rapids or falls, points where significant inflows occur at the confluence of rivers, or other factors that may restrict hydrologic interaction between the wetlands or parts of a single wetland.	1	
Step 3	Delineate the boundary of the welland to be rated such that all areas of interest that are contiguous to and within the areas where the hydrology does not change significantly, i.e. areas that have a high degree of hydrologic interaction are included within the scoring boundary.	/	
Step 4	Determine if artificial boundaries, such as property lines, state lines, roads, railroad embankments, etc., are present. These should not be used to establish scoring boundaries unless they coincide with areas where the hydrologic regime changes.	/	
Step 5	In all instances, the Rater may enlarge the minimum scoring boundaries discussed here to score together wetlands that could be scored separately.		/
Step 6	Consult ORAM Manual Section 5.0 for how to establish scoring boundaries for wetlands that form a patchwork on the landscape, divided by artificial boundaries, contiguous to streams, lakes or rivers, or for dual classifications.	(

End of Scoring Boundary Determination. Begin Narrative Rating on next page.

Narrative Rating

INSTRUCTIONS. Answer each of the following questions. Questions 1, 2, 3 and 4 should be answered based on information obtained from the site visit or the literature *and* by submitting a Data Services Request to the Ohio Department of Natural Resources, Division of Natural Areas and Preserves, Natural Heritage Data Services, 1889 Fountain Square Court, Building F-1, Columbus, Ohio 43224, 614-265-6453 (phone), 614-265-3096 (fax), <u>http://www.dnr.state.oh.us/dnap</u>. The remaining questions are designed to be answered primarily by the results of the site visit. Refer to the User's Manual for descriptions of these wetland types. Note: "Critical habitat" is legally defined in the Endangered Species Act and is the geographic area containing physical or biological features essential to the conservation of a listed species or as an area that may require special management considerations or protection. The Rater should contact the Region 3 Headquarters or the Columbus Ecological Services Office for updates as to whether critical habitat has been designated for other federally listed threatened or endangered species. "Documented" means the wetland is listed in the appropriate State of Ohio database.

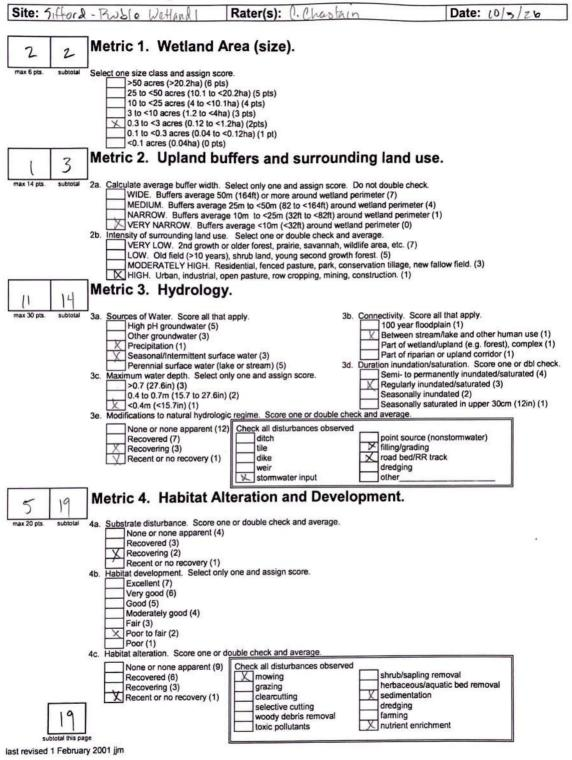
#	Question	Circle one	\frown
1	Critical Habitat. Is the wetland in a township, section, or subsection of a United States Geological Survey 7.5 minute Quadrangle that has been designated by the U.S. Fish and Wildlife Service as "critical habitat" for any threatened or endangered plant or animal species? Note: as of January 1, 2001, of the federally listed endangered or threatened species which can be found in Ohio, the Indiana Bat has had critical habitat designated (50 CFR 17.95(a)) and the piping plover has had critical habitat proposed (65 FR 41812 July 6, 2000).	YES Wetland should be evaluated for possible Category 3 status Go to Question 2	NO Go to Question 2
2	Threatened or Endangered Species. Is the wetland known to contain an individual of, or documented occurrences of federal or state-listed threatened or endangered plant or animal species?	YES Wetland is a Category 3 wetland. Go to Question 3	NO Go to Question 3
3	Documented High Quality Wetland. Is the wetland on record in Natural Heritage Database as a high quality wetland?	YES Wetland is a Category 3 wetland Go to Question 4	NO Go to Question 4
4	Significant Breeding or Concentration Area. Does the wetland contain documented regionally significant breeding or nonbreeding waterfowl, neotropical songbird, or shorebird concentration areas?	YES Wetland is a Category 3 wetland Go to Question 5	NO Go to Question 5
5	Category 1 Wetlands. Is the wetland less than 0.5 hectares (1 acre) in size and hydrologically isolated and either 1) comprised of vegetation that is dominated (greater than eighty per cent areal cover) by <i>Phalaris arundinacea</i> , <i>Lythrum salicaria</i> , or <i>Phragmites australis</i> , or 2) an acidic pond created or excavated on mined lands that has little or no vegetation?	YES Wetland is a Category 1 wetland Go to Question 6	NO Go to Question 6
6	Bogs. Is the wetland a peat-accumulating wetland that 1) has no significant inflows or outflows, 2) supports acidophilic mosses, particularly <i>Sphagnum</i> spp., 3) the acidophilic mosses have >30% cover, 4) at least one species from Table 1 is present, and 5) the cover of invasive species (see Table 1) is <25%?	YES Wetland is a Category 3 wetland Go to Question 7	NO Go to Question 7
7	Fens. Is the wetland a carbon accumulating (peat, muck) wetland that is saturated during most of the year, primarily by a discharge of free flowing, mineral rich, ground water with a circumneutral ph (5.5-9.0) and with one or more plant species listed in Table 1 and the cover of invasive species listed in Table 1 is <25%?	YES Wetland is a Category 3 wetland Go to Question 8a	NO Go to Question 8a
8a	"Old Growth Forest." Is the wetland a forested wetland and is the forest characterized by, but not limited to, the following characteristics: overstory canopy trees of great age (exceeding at least 50% of a projected maximum attainable age for a species); little or no evidence of human-caused understory disturbance during the past 80 to 100 years; an all-aged structure and multilayered canopies; aggregations of canopy trees interspersed with canopy gaps; and significant numbers of standing dead snags and downed logs?	YES Wetland is a Category 3 wetland. Go to Question 8b	NO Go to Question 8b

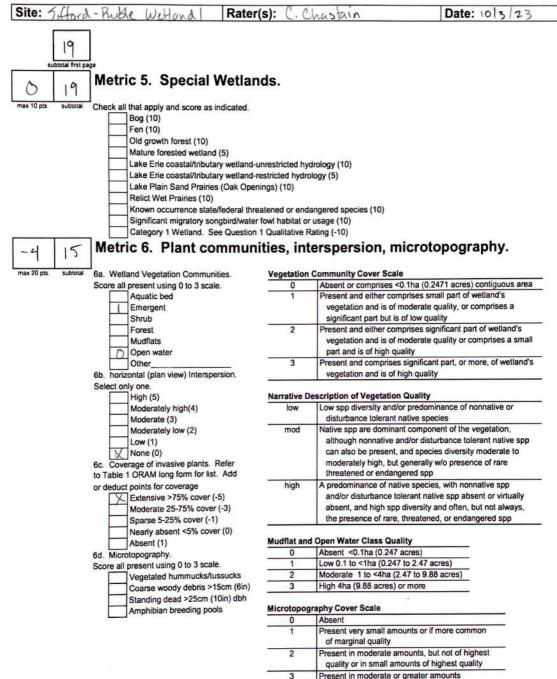
8b	Mature forested wetlands. Is the wetland a forested wetland with 50% or more of the cover of upper forest canopy consisting of	YES	NO
	deciduous trees with large diameters at breast height (dbh), generally diameters greater than 45cm (17.7in) dbh?	Wetland should be evaluated for possible Category 3 status	Go to Question 9a
		Go to Question 9a	-
9a	Lake Erie coastal and tributary wetlands. Is the wetland located at an elevation less than 575 feet on the USGS map, adjacent to this	YES	ON
9b	elevation, or along a tributary to Lake Erie that is accessible to fish?	Go to Question 9b	Go to Question 10
50	Does the wetland's hydrology result from measures designed to prevent erosion and the loss of aquatic plants, i.e. the wetland is partially hydrologically restricted from Lake Erie due to lakeward or landward dikes or other hydrological controls?	YES Wetland should be evaluated for possible Category 3 status	NO Go to Question 9c
0.0		Go to Question 10	
9c Are Lake Erie water levels the wetland's primary hydrological influence, i.e. the wetland is hydrologically unrestricted (no lakeward or upland border alterations), or the wetland can be characterized as an "estuarine" wetland with lake and river influenced hydrology. These include sandbar deposition wetlands, estuarine wetlands, river mouth		YES NO Go to Question 9d Go to Ques	
9d	wetlands, or those dominated by submersed aquatic vegetation.		
90	Does the wetland have a predominance of native species within its vegetation communities, although non-native or disturbance tolerant	YES	NO
	native species can also be present?	Wetland is a Category 3 wetland	Go to Question 9e
		Go to Question 10	
9e	Does the wetland have a predominance of non-native or disturbance tolerant native plant species within its vegetation communities?	YES Wetland should be evaluated for possible Category 3 status Go to Question 10	NO Go to Question 10
10	Lake Plain Sand Prairies (Oak Openings) Is the wetland located in	YES	NO
	Lucas, Fulton, Henry, or Wood Counties and can the wetland be characterized by the following description: the wetland has a sandy substrate with interspersed organic matter, a water table often within several inches of the surface, and often with a dominance of the	Wetland is a Category 3 wetland.	Go to Question 11
	gramineous vegetation listed in Table 1 (woody species may also be present). The Ohio Department of Natural Resources Division of Natural Areas and Preserves can provide assistance in confirming this type of wetland and its quality.	Go to Question 11	
11	Relict Wet Prairies. Is the wetland a relict wet prairie community	YES	(NO)
	dominated by some or all of the species in Table 1. Extensive prairies were formerly located in the Darby Plains (Madison and Union Counties), Sandusky Plains (Wyandot, Crawford, and Marion Counties), northwest Ohio (e.g. Erie, Huron, Lucas, Wood Counties), and portions of western Ohio Counties (e.g. Darke, Mercer, Miami,	Wetland should be evaluated for possible Category 3 status	Complete Quantitative Rating
	Montgomery, Van Wert etc.).	Complete Quantitative Rating	

Table 1. Characteristic plant species.

invasive/exotic spp	fen species	bog species	Oak Opening species	wet prairle species
Lythrum salicaria Myriophyllum spicatum Najas minor Phalaris arundinacea Phragmites australis Potamogeton crispus Ranunus ficaria Rhamnus frangula Typha angustifolia Typha xglauca	Zygadenus elegans var. glaucus Cacalia plantaginea Carex flava Carex sterilis Carex sterilis Carex sterilis Carex stricta Deschampsia caespitosa Eleocharis rostellata Eriophorum viridicarinatum Gentianopsis spp. Lobelia kalmii Parnassia glauca Potentilla fruticosa Rhamnus alnifolia Rhynchospora capillacea Salix candida Salix myricoides Salix serissima Solidago ohioensis Tofieldia glutinosa Triglochin malustre	Calla palustris Carex atlantica var. capillacea Carex oligosperma Carex trisperma Carex trisperma Chamaedaphne calyculata Decodon verticillatus Eriophorum virginicum Larix laricina Nemopanthus mucronatus Schechzeria palustris Sphagnum spp. Vaccinium macrocarpon Vaccinium oxycoccos Woodwardia virginica Xyris difformis	Carex cryptolepis Carex lasiocarpa Carex stricta Cladium mariscoides Calamagrostis stricta Calamagrostis canadensis Quercus palustris	Calamagrostis canadensis Calamogrostis stricia Carex atherodes Carex buxbaumii Carex pelliia Gentiana andrewsii Helianthus grosseserratus Liatris spicata Lysimachia quadriflora Lythrum alatum Pyenanthemum virginianum Silphium terebinthinaceum Sorghastrum nutans Spartina pectinata Solidago riddellii

End of Narrative Rating. Begin Quantitative Rating on next page.





15

End of Quantitative Rating. Complete Categorization Worksheets.

and of highest quality

8

		circle answer or insert score	Result
Narrative Rating	Question 1 Critical Habitat	YES NO	If yes, Category 3.
	Question 2. Threatened or Endangered Species	YES NO	If yes, Category 3.
	Question 3. High Quality Natural Wetland	YES NO	If yes, Category 3.
	Question 4. Significant bird habitat	YES NO	If yes, Category 3.
	Question 5. Category 1 Wetlands	YES NO	If yes, Category 1.
	Question 6. Bogs	YES NO	If yes, Category 3.
	Question 7. Fens	YES NO	If yes, Category 3.
	Question 8a. Old Growth Forest	YES NO	If yes, Category 3.
	Question 8b. Mature Forested Wetland	YES NO	If yes, evaluate for Category 3; may also be 1 or 2.
	Question 9b. Lake Erie Wetlands - Restricted	YES NO	If yes, evaluate for Category 3; may also be 1 or 2.
	Question 9d. Lake Erie Wetlands – Unrestricted with native plants	YES NO	If yes, Category 3
	Question 9e. Lake Erie Wetlands - Unrestricted with invasive plants	YES NO	If yes, evaluate for Category 3; may also be 1 or 2.
	Question 10. Oak Openings	YES NO	If yes, Category 3
	Question 11. Relict Wet Prairies	YES NO	If yes, evaluate for Category 3; may also be 1 or 2.
Quantitative Rating	Metric 1. Size	2	
	Metric 2. Buffers and surrounding land use	1	
	Metric 3. Hydrology	11	
	Metric 4. Habitat	5	STREET FALL
	Metric 5. Special Wetland Communities	0	
	Metric 6. Plant communities, interspersion, microtopography	- 4	
	TOTAL SCORE		Category based on scor

ORAM Summary Worksheet

Complete Wetland Categorization Worksheet.

15

Category based on score breakpoints

1

Category

Wetland Categorization Worksheet

Choices	Circle one	~	Evaluation of Categorization Result of ORAM
Did you answer "Yes" to any of the following questions: Narrative Rating Nos. 2, 3, 4, 6, 7, 8a, 9d, 10	YES Wetland is categorized as a Category 3 wetland	(NO)	Is quantitative rating score /ess than the Category 2 scoring threshold (excluding gray zone)? If yes, reevaluate the category of the wetland using the narrative criteria in OAC Rule 3745-1-54(C) and biological and/or functional assessments to determine if the wetland has been over-categorized by the ORAM
Did you answer "Yes" to any of the following questions: Narrative Rating Nos. 1, 8b, 9b, 9e, 11	YES Wetland should be evaluated for possible Category 3 status	NO O	Evaluate the wetland using the 1) narrative criteria in OAC Rule 3745-1-54(C) and 2) the quantitative rating score. If the wetland is determined to be a Category 3 wetland using either of these, it should be categorized as a Category 3 wetland. Detailed biological and/or functional assessments may also be used to determine the wetland's category.
Did you answer "Yes" to Narrative Rating No. 5	YES Wetland is categorized as a Category 1 wetland	NO	Is quantitative rating score greater than the Category 2 scoring threshold (including any gray zone)? If yes, reevaluate the category of the wetland using the narrative criteria in OAC Rule 3745-1-54(C) and biological and/or functional assessments to determine if the wetland has been under-categorized by the ORAM
Does the quantitative score fall within the scoring range of a Category 1, 2, or 3 wetland?	YES Wetland is assigned to the appropriate category based on the scoring range	NO	If the score of the wetland is located within the scoring range for a particular category, the wetland should be assigned to that category. In all instances however, the narrative criteria described in OAC Rule 3745-1-54(C) can be used to clarify or change a categorization based on a quantitative score.
Does the quantitative score fall with the "gray zone" for Category 1 or 2 or Category 2 or 3 wetlands?	YES Wetland is assigned to the higher of the two categories or assigned to a category based on detailed assessments and the narrative criteria	NO	Rater has the option of assigning the wetland to the higher of the two categories or to assign a category based on the results of a nonrapid wetland assessment method, e.g. functional assessment, biological assessment, etc. and a consideration of the narrative criteria in OAC rule 3745-1- 54(C).
Does the wetland otherwise exhibit moderate OR superior hydrologic OR habitat, OR recreational functions AND the wetland was not categorized as a Category 2 wetland (in the case of moderate functions) or a Category 3 wetland (in the case of superior functions) by this method?	YES Wetland was undercategorized by this method. A written justification for recategorization should be provided on Background Information Form	NO Wetland is assigned to category as determined by the ORAM.	A wetland may be undercategorized using this method, but still exhibit one or more superior functions, e.g. a wetland's biotic communities may be degraded by human activities, but the wetland may still exhibit superior hydrologic functions because of its type, landscape position, size, loca or regional significance, etc. In this circumstance, the narrative criteria in OAC Rule 3745-1-54(C)(2) and (3) are conrected. A written justification with supporting reasons or information for this determination should be provided.

Final Category Choose one Category 1 Category 2 Category 3

End of Ohio Rapid Assessment Method for Wetlands.

	Ohio Rapid Assessment Metho 10 Page Form for Wetland Cat	
Version 5.0	Background Information Scoring Boundary Worksheet Narrative Rating Field Form Quantitative Rating ORAM Summary Worksheet Wetland Categorization Worksheet	Ohio EPA, Division of Surface Water Final: February 1, 2001

Instructions

The investigator is *STRONGLY URGED* to read the Manual for Using the Ohio Rapid Assessment Method for Wetlands for further elaboration and discussion of the questions below prior to using the rating forms.

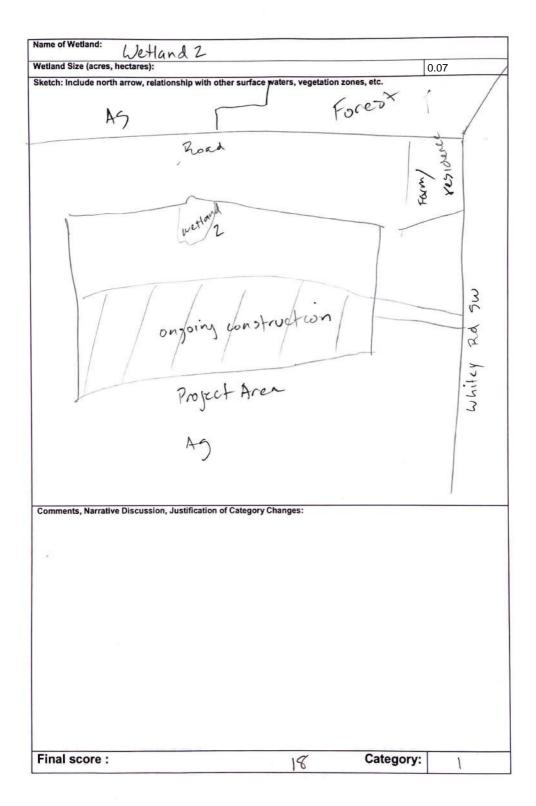
The Narrative Rating is designed to categorize a wetland or to provide alerts to the Rater based on the presence or possible presence of threatened or endangered species. The presence or proximity of such species is often an indicator of the quality and lack of disturbance of the wetland being evaluated. In addition, it is designed to categorize certain wetlands as very low quality (Category 1) or very high quality (Category 3) regardless of the wetland's score on the Quantitative Rating. In addition, the Narrative Rating also alerts the investigator that a particular wetland *may* be a Category 3 wetland, again, regardless of the wetland's score on the Quantitative Rating.

It is VERY IMPORTANT to properly and thoroughly answer each of the questions in the ORAM in order to properly categorize a wetland. To *properly* answer all the questions, the boundaries of the wetland being assessed must be correctly identified. Refer to Scoring Boundary worksheet and the User's Manual for a discussion of how to determine the "scoring boundaries." In some instances, the scoring boundaries may differ from the "jurisdictional boundaries."

Refer to the most recent ORAM Score Calibration Report for the scoring breakpoints between wetland categories. The most recent version of this document is posted on Ohio EPA's Division of Surface Water web page at: <u>http://www.epa.ohio.gov/dsw/wetlands/WetlandEcologySection.aspx</u>

Name: Cyms Chastain
Date: 10/7/23
Affiliation: Stantec
Address: 10200 Alliance Rd Suite 300 Cincinnati, 0H 45242
Phone Number: 513 - 942 - 9207
e-mail address: Cyrus, Charstain & stantee, com
Name of Wetland: Witland 2
Vegetation Communit(ies):
HGM Class(es): Depressional
Location of Wetland: include map, address, north arrow, landmarks, distances, roads, etc.
Wetland 35 Rancuster Th Roject Area 155 73
199
Lat/Long or UTM Coordinate 39.726870 - 82.687659
Amanda, OH
County Fairfield County
Township Greenfield township / TO14N
Section and Subsection ROIQW 55
Hydrologic Unit Code 050302040401
Site Visit (013/23
National Wetland Inventory Map N/A
Ohio Wetland Inventory Map
Soil Survey Wallington aloud (page)
Delineation report/map See cuological Report

Background Information



Scoring Boundary Worksheet

INSTRUCTIONS. The initial step in completing the ORAM is to identify the "scoring boundaries" of the wetland being rated. In many instances this determination will be relatively easy and the scoring boundaries will coincide with the "jurisdictional boundaries." For example, the scoring boundary of an isolated cattail marsh located in the middle of a farm field will likely be the same as that wetland's jurisdictional boundaries. In other instances, however, the scoring boundary will not be as easily determined. Wetlands that are small or isolated from other surface waters often form large contiguous areas or heterogeneous complexes of wetland and upland. In separating wetlands for scoring purposes, the hydrologic regime of the wetland is the main criterion that should be used. Boundaries between contiguous or connected wetlands should be established where the volume, flow, or velocity of water moving through the wetland changes significantly. Areas with a high degree of hydrologic interaction should be scored as a single wetland. In determining a wetland's scoring boundaries, use the guidelines in the ORAM Manual Section 5.0. In certain instances, it may be difficult to establish the scoring boundary for the wetland being rated. These problem situations include wetlands that form a patchwork on the landscape, wetlands divided by artificial boundaries like property fences, roads, or railroad embankments, wetlands that are contiguous with streams, lakes, or rivers, and estuarine or coastal wetlands. These situations are discussed below, however, it is recommended that Rater contact Ohio EPA, Division of Surface Water, 401/Wetlands Section if there are additional questions or a need for further clarification of the appropriate scoring boundaries of a particular wetland.

#	Steps in properly establishing scoring boundaries	done?	not applicable
Step 1	Identify the wetland area of interest. This may be the site of a proposed impact, a reference site, conservation site, etc.	1	
Step 2	tep 2 Identify the locations where there is physical evidence that hydrology changes rapidly. Such evidence includes both natural and human-induced changes including, constrictions caused by berms or dikes, points where the water velocity changes rapidly at rapids or falls, points where significant inflows occur at the confluence of rivers, or other factors that may restrict hydrologic interaction between the wetlands or parts of a single wetland.		
Step 3	Delineate the boundary of the wetland to be rated such that all areas of interest that are contiguous to and within the areas where the hydrology does not change significantly, i.e. areas that have a high degree of hydrologic interaction are included within the scoring boundary.	/	
Step 4	Determine if artificial boundaries, such as property lines, state lines, roads, railroad embankments, etc., are present. These should not be used to establish scoring boundaries unless they coincide with areas where the hydrologic regime changes.	1	
Step 5	In all instances, the Rater may enlarge the minimum scoring boundaries discussed here to score together wetlands that could be scored separately.		/
Step 6	tep 6 Consult ORAM Manual Section 5.0 for how to establish scoring boundaries for wetlands that form a patchwork on the landscape, divided by artificial boundaries, contiguous to streams, lakes or rivers or for dual classifications.		()

End of Scoring Boundary Determination. Begin Narrative Rating on next page.

Narrative Rating

INSTRUCTIONS. Answer each of the following questions. Questions 1, 2, 3 and 4 should be answered based on information obtained from the site visit or the literature *and* by submitting a Data Services Request to the Ohio Department of Natural Resources, Division of Natural Areas and Preserves, Natural Heritage Data Services, 1889 Fountain Square Court, Building F-1, Columbus, Ohio 43224, 614-265-6453 (phone), 614-265-3096 (fax), <u>http://www.dnr.state.oh.us/dnap</u>. The remaining questions are designed to be answered primarily by the results of the site visit. Refer to the User's Manual for descriptions of these wetland types. Note: "Critical habitat" is legally defined in the Endangered Species Act and is the geographic area containing physical or biological features essential to the conservation of a listed species or as an area that may require special management considerations or protection. The Rater should contact the Region 3 Headquarters or the Columbus Ecological Services Office for updates as to whether critical habitat has been designated for other federally listed threatened or endangered species. "Documented" means the wetland is listed in the appropriate State of Ohio database.

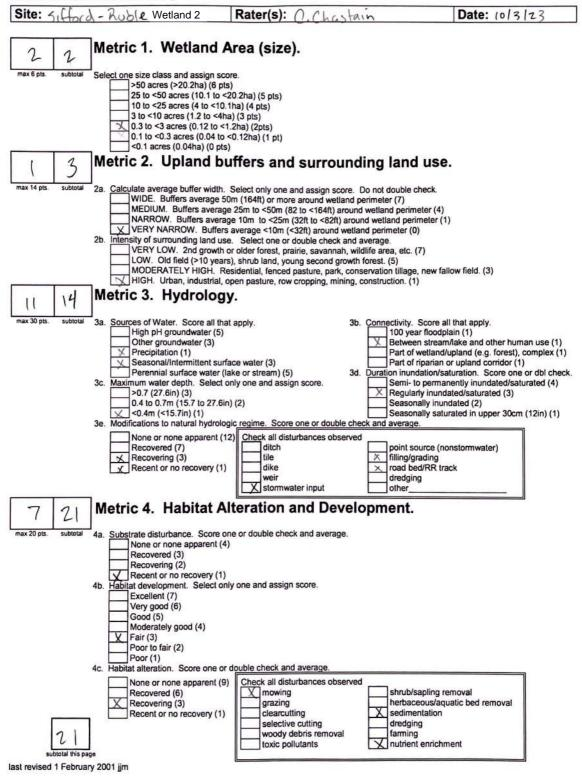
#	Question	Circle one	\frown
1	Critical Habitat. Is the wetland in a township, section, or subsection of a United States Geological Survey 7.5 minute Quadrangle that has been designated by the U.S. Fish and Wildlife Service as "critical habitat" for any threatened or endangered plant or animal species? Note: as of January 1, 2001, of the federally listed endangered or threatened species which can be found in Ohio, the Indiana Bat has had critical habitat designated (50 CFR 17.95(a)) and the piping plover has had critical habitat proposed (65 FR 41812 July 6, 2000).	YES Wetland should be evaluated for possible Category 3 status Go to Question 2	NO Go to Question 2
2	Threatened or Endangered Species. Is the wetland known to contain an individual of, or documented occurrences of federal or state-listed threatened or endangered plant or animal species?	YES Wetland is a Category 3 wetland. Go to Question 3	Go to Question 3
3	Documented High Quality Wetland. Is the wetland on record in Natural Heritage Database as a high quality wetland?	YES Wetland is a Category 3 wetland Go to Question 4	Go to Question 4
4	Significant Breeding or Concentration Area. Does the wetland contain documented regionally significant breeding or nonbreeding waterfowl, neotropical songbird, or shorebird concentration areas? Wetland is a 3 wetland Go to Questi		NO Go to Question 5
5	Category 1 Wetlands. Is the wetland less than 0.5 hectares (1 acre) in size and hydrologically isolated and either 1) comprised of vegetation that is dominated (greater than eighty per cent areal cover) by Phalaris arundinacea, Lythrum salicaria, or Phragmites australis, or 2) an acidic pond created or excavated on mined lands that has little or no vegetation?	YES Wetland is a Category 1 wetland Go to Question 6	RO Go to Question 6
6	no vegetation? Go to duest Bogs. Is the wetland a peat-accumulating wetland that 1) has no significant inflows or outflows, 2) supports acidophilic mosses, particularly Sphagnum spp., 3) the acidophilic mosses have >30% cover, 4) at least one species from Table 1 is present, and 5) the cover of invasive species (see Table 1) is <25%?		NO Go to Question 7
Z	Fens. Is the wetland a carbon accumulating (peat, muck) wetland that is saturated during most of the year, primarily by a discharge of free flowing, mineral rich, ground water with a circumneutral ph (5.5-9.0) and with one or more plant species listed in Table 1 and the cover of invasive species listed in Table 1 is <25%?		Go to Question 8a
8a	"Old Growth Forest." is the wetland a forested wetland and is the forest characterized by, but not limited to, the following characteristics: overstory canopy trees of great age (exceeding at least 50% of a projected maximum attainable age for a species); little or no evidence of human-caused understory disturbance during the past 80 to 100 years; an all-aged structure and multilayered canopies; aggregations of canopy trees interspersed with canopy gaps; and significant numbers of standing dead snags and downed logs?	YES Wetland is a Category 3 wetland. Go to Question 8b	Go to Question 8t

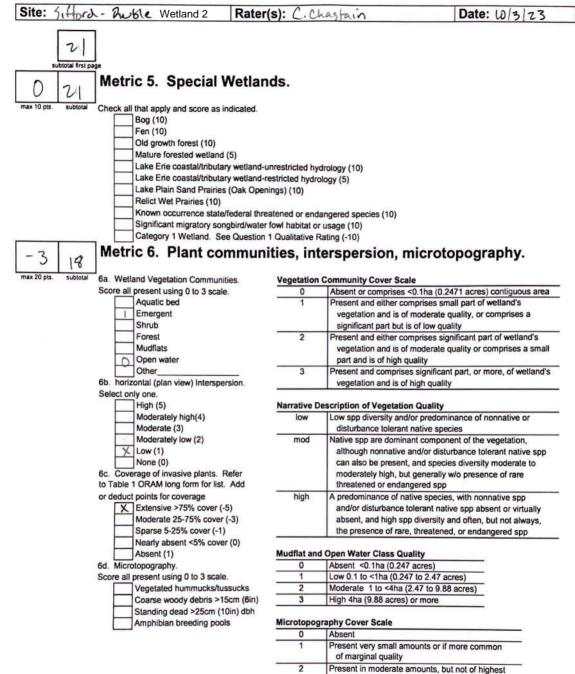
8b	Mature forested wetlands. Is the wetland a forested wetland with 50% or more of the cover of upper forest canopy consisting of	YES	NO
	deciduous trees with large diameters at breast height (dbh), generally diameters greater than 45cm (17.7in) dbh?	Wetland should be evaluated for possible Category 3 status.	Go to Question 9a
		Go to Question 9a	0
9a	Lake Erle coastal and tributary wetlands. Is the wetland located at an elevation less than 575 feet on the USGS map, adjacent to this adjusted by the second seco	YES	NO
9b	elevation, or along a tributary to Lake Erie that is accessible to fish?	Go to Question 9b	Go to Question 10
aD	Does the wetland's hydrology result from measures designed to prevent erosion and the loss of aquatic plants, i.e. the wetland is partially hydrologically restricted from Lake Erie due to lakeward or landward dikes or other hydrological controls?	YES Wetland should be evaluated for possible Category 3 status	NO Go to Question 9c
		Go to Question 10	
9c	Are Lake Erie water levels the wetland's primary hydrological influence,	YES	NO
	i.e. the wetland is hydrologically unrestricted (no lakeward or upland border alterations), or the wetland can be characterized as an "estuarine" wetland with lake and river influenced hydrology. These include sandbar deposition wetlands, estuarine wetlands, river mouth wetlands, or those dominated by submersed aquatic vecetation.	Go to Question 9d	Go to Question 10
9d	Does the wetland have a predominance of native species within its	YES	NO
	vegetation communities, although non-native or disturbance tolerant native species can also be present?	Wetland is a Category 3 wetland	Go to Question 9e
		Go to Question 10	
9e	Does the wetland have a predominance of non-native or disturbance	YES	NO
	tolerant native plant species within its vegetation communities?	Wetland should be evaluated for possible Category 3 status	Go to Question 10
		Go to Question 10	1992
10	Lake Plain Sand Prairies (Oak Openings) Is the wetland located in Lucas, Fulton, Henry, or Wood Counties and can the wetland be	YES	NO
	characterized by the following description: the wetland has a sandy substrate with interspersed organic matter, a water table often within several inches of the surface, and often with a dominance of the	Wetland is a Category 3 wetland.	Go to Question 11
	gramineous vegetation listed in Table 1 (woody species may also be present). The Ohio Department of Natural Resources Division of Natural Areas and Preserves can provide assistance in confirming this type of wetland and its quality.	Go to Question 11	
11	Relict Wet Prairies. Is the wetland a relict wet prairie community	YES	(NO)
	dominated by some or all of the species in Table 1. Extensive prairies were formerly located in the Darby Plains (Madison and Union	Wetland should be	Complete
	Counties), Sandusky Plains (Wyandot, Crawford, and Marion	evaluated for possible	Complete Quantitative
	Counties), northwest Ohio (e.g. Erie, Huron, Lucas, Wood Counties), and portions of western Ohio Counties (e.g. Darke, Mercer, Miami,	Category 3 status	Rating
	Montgomery, Van Wert etc.).	Complete Quantitative Rating	

Table 1. Characteristic plant species.

Invasive/exotic spp	fen species	bog species	0ak Opening species	wet prairie species
Lythrum salicaria	Zygadenus elegans var. glaucus	Calla palustris	Carex cryptolepis	Calamagrostis canadensis
Myriophyllum spicatum	Cacalia plantaginea	Carex atlantica var. capillacea	Carex lasiocarpa	Calamogrostis stricta
Najas minor	Carex flava	Carex echinata	Carex stricta	Carex atherodes
Phalaris arundinacea	Carex sterilis	Carex oligosperma	Cladium mariscoides	Carex buxbaumii
Phragmites australis	Carex stricta	Carex trisperma	Calamagrostis stricta	Carex pellita
Potamogeton crispus	Deschampsia caespitosa	Chamaedaphne calyculata	Calamagrostis canadensis	Carex sartwellii
Ranunculus ficaria	Eleocharis rostellata	Decodon verticillatus	Quercus palustris	Gentiana andrewsii
Rhamnus frangula	Eriophorum viridicarinatum	Eriophorum virginicum	•	Helianthus grosseserratus
Typha angustifolia	Gentianopsis spp.	Larix laricina		Liatris spicata
Typha xglauca	Lobelia kalmii	Nemopanthus mucronatus		Lysimachia quadriflora
	Parnassia glauca	Schechzeria palustris		Lythrum alatum
	Potentilla fruticosa	Sphagnum spp.		Pycnanthemum virginianum
	Rhamnus alnifolia	Vaccinium macrocarpon		Silphium terebinthinaceum
	Rhynchospora capillacea	Vaccinium corymbosum		Sorghastrum nutans
	Salix candida	Vaccinium oxycoccos		Spartina pectinata
	Salix myricoides	Woodwardia virginica		Solidago riddellii
	Salix serissima	Xyris difformis		
	Solidago ohioensis	ing in any of the		
	Tofieldia glutinosa			
	Triglochin maritimum			
	Triglochin palustre			

End of Narrative Rating. Begin Quantitative Rating on next page.





18

End of Quantitative Rating. Complete Categorization Worksheets.

3

quality or in small amounts of highest quality Present in moderate or greater amounts

and of highest quality

ORAM Summary Worksheet

		circle answer or insert score	Result
Narrative Rating	Question 1 Critical Habitat	YES NO	If yes, Category 3.
	Question 2. Threatened or Endangered Species	YES NO	If yes, Category 3.
	Question 3. High Quality Natural Wetland	YES NO	If yes, Category 3.
	Question 4. Significant bird habitat	YES NO	If yes, Category 3.
	Question 5. Category 1 Wetlands	YES NO	If yes, Category 1.
	Question 6. Bogs	YES NO	If yes, Category 3.
	Question 7. Fens	YES NO	If yes, Category 3.
	Question 8a. Old Growth Forest	YES NO	If yes, Category 3.
	Question 8b. Mature Forested Wetland	YES NO	If yes, evaluate for Category 3; may also be 1 or 2.
	Question 9b. Lake Erie Wetlands - Restricted	YES NO	If yes, evaluate for Category 3; may also be 1 or 2.
	Question 9d. Lake Erie Wetlands – Unrestricted with native plants	YES NO	If yes, Category 3
	Question 9e. Lake Erie Wetlands - Unrestricted with invasive plants	YES NO	If yes, evaluate for Category 3; may also be 1 or 2.
	Question 10. Oak Openings	YES NO	If yes, Category 3
	Question 11. Relict Wet Prairies	YES NO	If yes, evaluate for Category 3; may also be 1 or 2.
Quantitative Rating	Metric 1. Size	2	States and the states
5	Metric 2. Buffers and surrounding land use	1	
	Metric 3. Hydrology	11	
	Metric 4. Habitat	7	
	Metric 5. Special Wetland Communities	0	The second
	Metric 6. Plant communities, interspersion, microtopography	-3	
	TOTAL SCORE	16	Category based on score breakpoints Catyory

Complete Wetland Categorization Worksheet.

Wetland Categorization Worksheet

Choices	Circle one	0	Evaluation of Categorization Result of ORAM
Did you answer "Yes" to any of the following questions: Narrative Rating Nos. 2, 3, 4, 6, 7, 8a, 9d, 10	YES Wetland is categorized as a Category 3 wetland	NO C	Is quantitative rating score less than the Category 2 scoring threshold (excluding gray zone)? If yes, reevaluate the category of the wetland using the narrative criteria in OAC Rule 3745-1-54(C) and biological and/or functional assessments to determine if the wetland has been over-categorized by the ORAM
Did you answer "Yes" to any of the following questions: Narrative Rating Nos. 1, 8b, 9b, 9e, 11	YES Wetland should be evaluated for possible Category 3 status	NO)	Evaluate the wetland using the 1) narrative criteria in OAC Rule 3745-1-54(C) and 2) the quantitative rating score. If the wetland is determined to be a Category 3 wetland using either of these, it should be categorized as a Category 3 wetland. Detailed biological and/or functional assessments may also be used to determine the wetland's category.
Did you answer "Yes" to Narrative Rating No. 5	YES Wetland is categorized as a Category 1 wetland	NO	Is quantitative rating score greater than the Category 2 scoring threshold (including any gray zone)? If yes, reevaluate the category of the wetland using the narrative criteria in OAC Rule 3745-1-54(C) and biological and/or functional assessments to determine if the wetland has been under-categorized by the ORAM
Does the quantitative score fall within the scoring range of a Category 1, 2, or 3 wetland?	YES Wetland is assigned to the appropriate category based on the scoring range	NO	If the score of the wetland is located within the scoring range for a particular category, the wetland should be assigned to that category. In all instances however, the narrative criteria described in OAC Rule 3745-1-54(C) can be used to clarify or change a categorization based on a quantitative score.
Does the quantitative score fall with the "gray zone" for Category 1 or 2 or Category 2 or 3 wetlands?	YES Wetland is assigned to the higher of the two categories or assigned to a category based on detailed assessments and the narrative criteria	NO	Rater has the option of assigning the wetland to the higher of the two categories or to assign a category based on the results of a nonrapid wetland assessment method, e.g. functional assessment, biological assessment, etc, and a consideration of the narrative criteria in OAC rule 3745-1- 54(C).
Does the wetland otherwise exhibit moderate OR superior hydrologic OR habitat, OR recreational functions AND the wetland was not categorized as a Category 2 wetland (in the case of moderate functions) or a Category 3 wetland (in the case of superior functions) by this method?	YES Wetland was undercategorized by this method. A written justification for recategorization should be provided on Background Information Form	NO Wetland is assigned to category as determined by the ORAM.	A wetland may be undercategorized using this method, but still exhibit one or more superior functions, e.g. a wetland's biotic communities may be degraded by human activities, but the wetland may still exhibit superior hydrologic functions because of its type, landscape position, size, local or regional significance, etc. In this circumstance, the narrative criteria in OAC Rule 3745-1-54(C)(2) and (3) are controlling, and the under-categorization should be corrected. A written justification with supporting reasons or information for this determination should be provided.

Final Category Choose one Category 1 Category 2 Category 3

End of Ohio Rapid Assessment Method for Wetlands.